

FEMA

FLOOD HAZARD INFORMATION

NOTES TO USERS

For information and questions about this Flood Insurance Rate Map (FIRM), available products associated

with this FIRM, including historic versions, the current map date for each FIRM panel, how to order

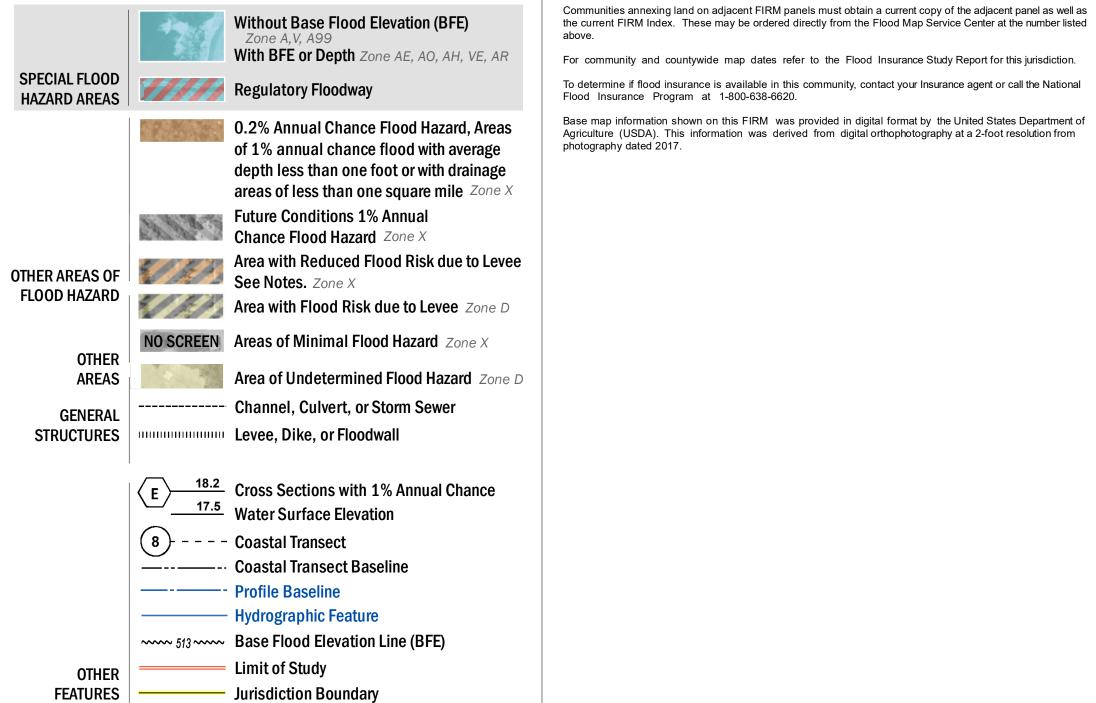
Map Service Center website at https://msc.fema.gov. Available products may include previously

issued Letters of Map Change, a Flood Insurance Study Report, and/or digital versions of this map.

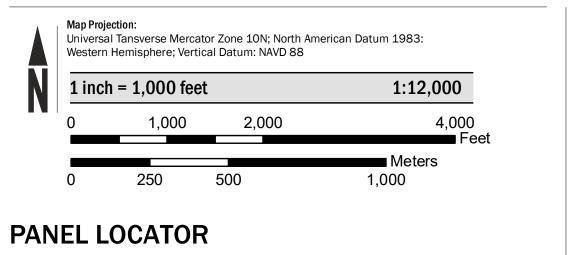
products, or the National Flood Insurance Program (NFIP) in general, please call the FEMA Map Information eXchange at 1-877-FEMA-MAP (1-877-336-2627) or visit the FEMA Flood

Many of these products can be ordered or obtained directly from the website.

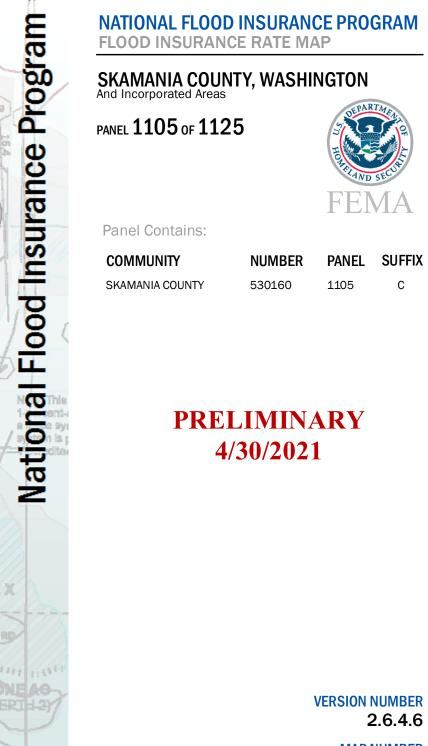
SEE FIS REPORT FOR DETAILED LEGEND AND INDEX MAP FOR FIRM PANEL LAYOUT THE INFORMATION DEPICTED ON THIS MAP AND SUPPORTING **DOCUMENTATION ARE ALSO AVAILABLE IN DIGITAL FORMAT AT** HTTPS://MSC.FEMA.GOV



SCALE







MAP NUMBER 53059C1105C

EFFECTIVE DATE