

FLOOD HAZARD INFORMATION

1100

1 pm

1/2

< E (

(8)

HAZARD AREAS

OTHER AREAS OF

FLOOD HAZARD

OTHER

AREAS

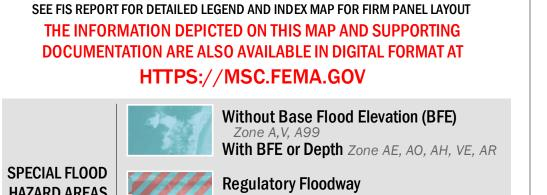
GENERAL

OTHER

FEATURES

STRUCTURES

NOTES TO USERS



0.2% Annual Chance Flood Hazard, Areas

of 1% annual chance flood with average

depth less than one foot or with drainage

areas of less than one square mile *Zone X*

Area with Reduced Flood Risk due to Levee

Area of Undetermined Flood Hazard Zone D

<u>18.2</u> Cross Sections with 1% Annual Chance

Area with Flood Risk due to Levee Zone D

Future Conditions 1% Annual

Chance Flood Hazard Zone X

See Notes. Zone X

NO SCREEN Areas of Minimal Flood Hazard Zone X

----- Channel, Culvert, or Storm Sewer

<u>17.5</u> Water Surface Elevation

Coastal Transect

------ Profile Baseline

Coastal Transect Baseline

- Hydrographic Feature

Jurisdiction Boundary

----- Base Flood Elevation Line (BFE)

Limit of Study

Levee, Dike, or Floodwall

For information and questions about this Flood Insurance Rate Map (FIRM), available products associated with this FIRM, including historic versions, the current map date for each FIRM panel, how to order products, or the National Flood Insurance Program (NFIP) in general, please call the FEMA Map Information eXchange at 1-877-FEMA-MAP (1-877-336-2627) or visit the FEMA Flood Map Service Center website at https://msc.fema.gov. Available products may include previously issued Letters of Map Change, a Flood Insurance Study Report, and/or digital versions of this map. Many of these products can be ordered or obtained directly from the website.


Communities annexing land on adjacent FIRM panels must obtain a current copy of the adjacent panel as well as the current FIRM Index. These may be ordered directly from the Flood Map Service Center at the number listed above.

For community and countywide map dates refer to the Flood Insurance Study Report for this jurisdiction.

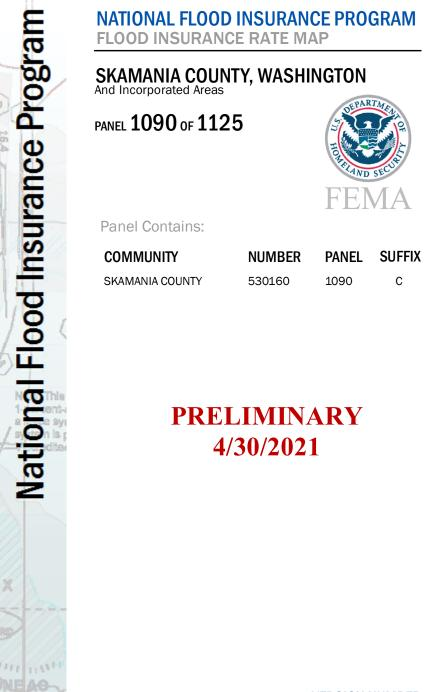
To determine if flood insurance is available in this community, contact your Insurance agent or call the National Flood Insurance Program at 1-800-638-6620.

Base map information shown on this FIRM was provided in digital format by the United States Department of Agriculture (USDA). This information was derived from digital orthophotography at a 2-foot resolution from photography dated 2017.

SCALE







FEMA

VERSION NUMBER 2.6.4.6

MAP NUMBER 53059C1090C

EFFECTIVE DATE