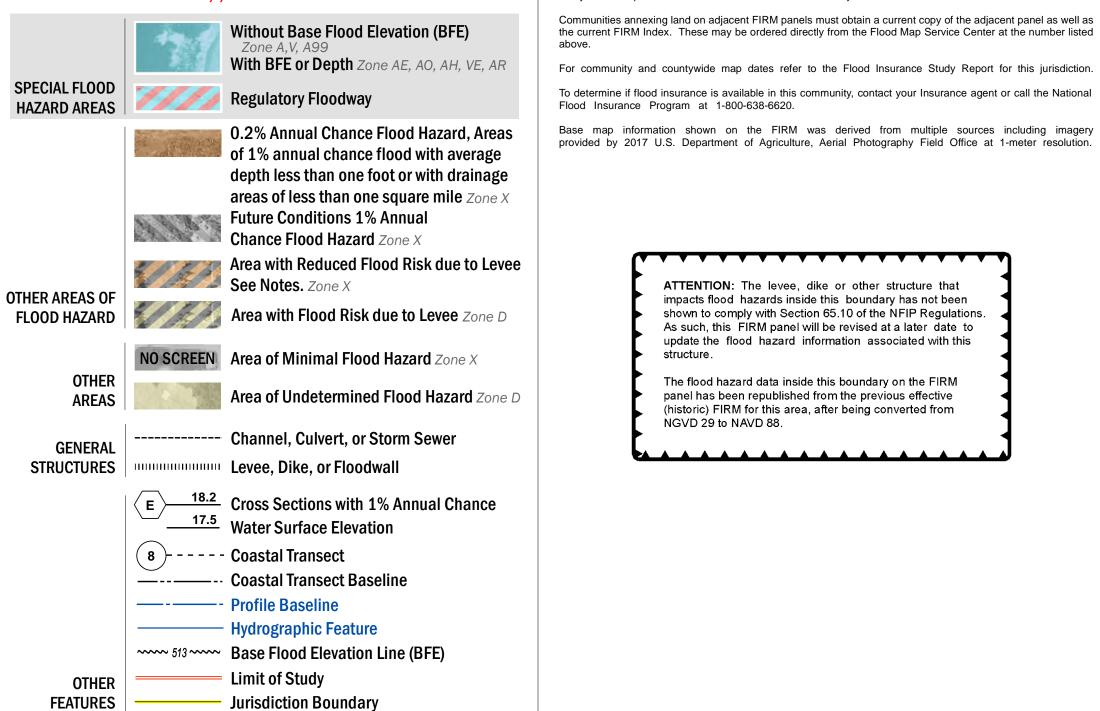


1075000 FT 0

FLOOD HAZARD INFORMATION

SEE FIS REPORT FOR DETAILED LEGEND AND INDEX MAP FOR FIRM PANEL LAYOUT THE INFORMATION DEPICTED ON THIS MAP AND SUPPORTING DOCUMENTATION ARE ALSO AVAILABLE IN DIGITAL FORMAT AT HTTPS://MSC.FEMA.GOV



NOTES TO USERS

For information and questions about this Flood Insurance Rate Map (FIRM), available products associated

with this FIRM, including historic versions, the current map date for each FIRM panel, how to order

products, or the National Flood Insurance Program (NFIP) in general, please call the FEMA Mapping and Insurance eXchange at 1-877-FEMA-MAP (1-877-336-2627) or visit the FEMA Flood

Map Service Center website at https://msc.fema.gov. Available products may include previously


issued Letters of Map Change, a Flood Insurance Study Report, and/or digital versions of this map.


Many of these products can be ordered or obtained directly from the website.

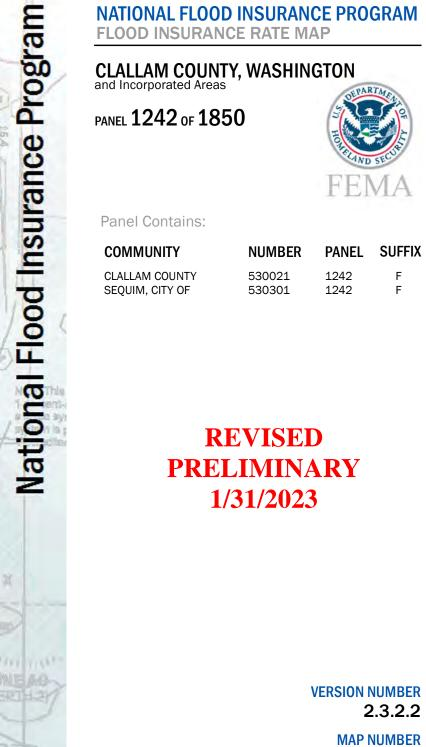
SCALE

1241

1243*







53009C1242F **EFFECTIVE DATE**