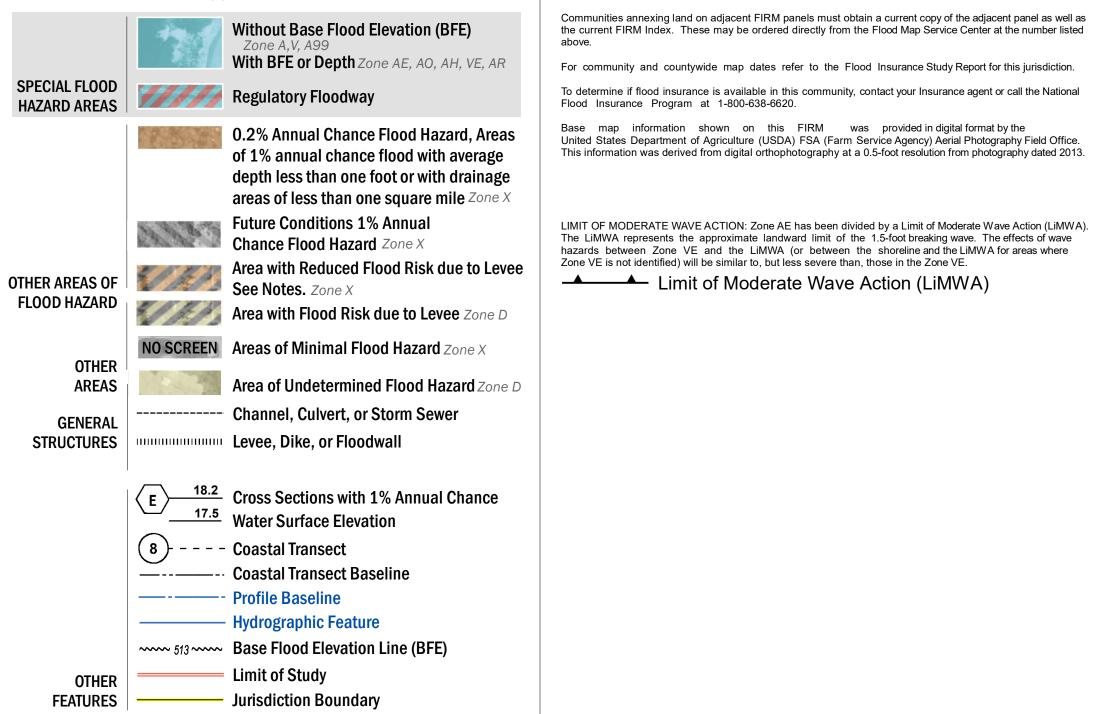


FLOOD HAZARD INFORMATION

SEE FIS REPORT FOR DETAILED LEGEND AND INDEX MAP FOR FIRM PANEL LAYOUT THE INFORMATION DEPICTED ON THIS MAP AND SUPPORTING DOCUMENTATION ARE ALSO AVAILABLE IN DIGITAL FORMAT AT HTTPS://MSC.FEMA.GOV



NOTES TO USERS

For information and questions about this Flood Insurance Rate Map (FIRM), available products associated

with this FIRM, including historic versions, the current map date for each FIRM panel, how to order

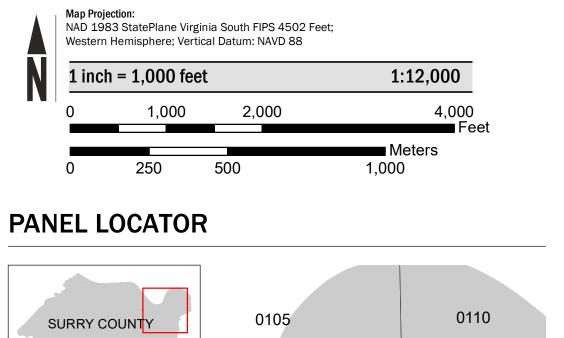
Map Service Center website at https://msc.fema.gov. Available products may include previously

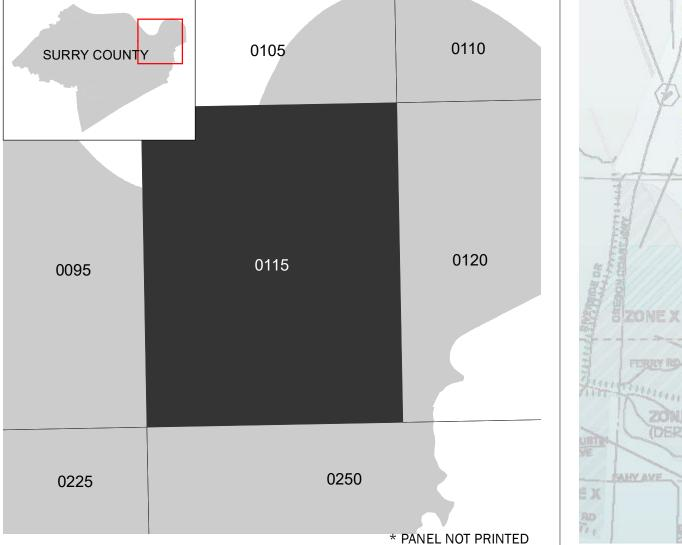
issued Letters of Map Change, a Flood Insurance Study Report, and/or digital versions of this map.

products, or the National Flood Insurance Program (NFIP) in general, please call the FEMA Map Information eXchange at 1-877-FEMA-MAP (1-877-336-2627) or visit the FEMA Flood

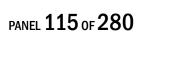
Many of these products can be ordered or obtained directly from the website.

SCALE





NATIONAL FLOOD INSURANCE PROGRAM FLOOD INSURANCE RATE MAP SURRY COUNTY, VIRGINIA (And Incorporated Areas)



Panel Contains:

National Flood Insurance Program

FEMA

COMMUNITY NUMBER SURRY COUNTY 510157 UNINCORPORATED AREAS

> PRELIMINARY 5/29/2020

> > VERSION NUMBER 2.5.3.6

FINA

PANEL SUFFIX

F

0115

MAP NUMBER 51181C0115F

MAP REVISED