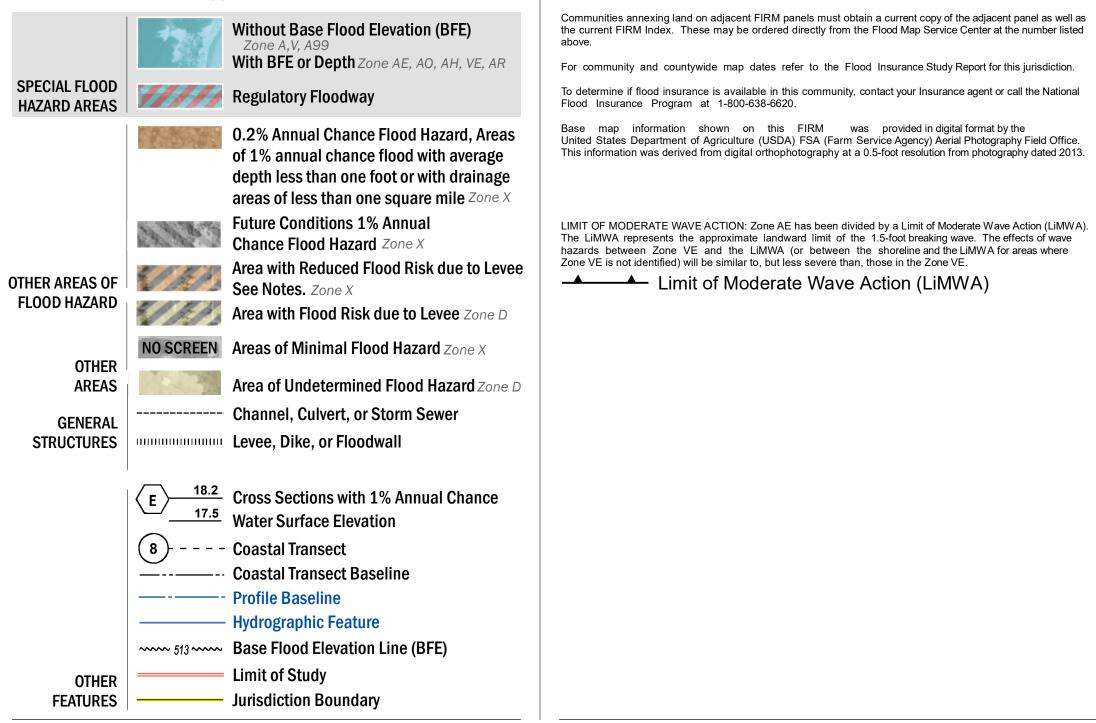


## **FLOOD HAZARD INFORMATION**

## SEE FIS REPORT FOR DETAILED LEGEND AND INDEX MAP FOR FIRM PANEL LAYOUT THE INFORMATION DEPICTED ON THIS MAP AND SUPPORTING DOCUMENTATION ARE ALSO AVAILABLE IN DIGITAL FORMAT AT HTTPS://MSC.FEMA.GOV



NOTES TO USERS

For information and questions about this Flood Insurance Rate Map (FIRM), available products associated

with this FIRM, including historic versions, the current map date for each FIRM panel, how to order

Map Service Center website at https://msc.fema.gov. Available products may include previously

issued Letters of Map Change, a Flood Insurance Study Report, and/or digital versions of this map.

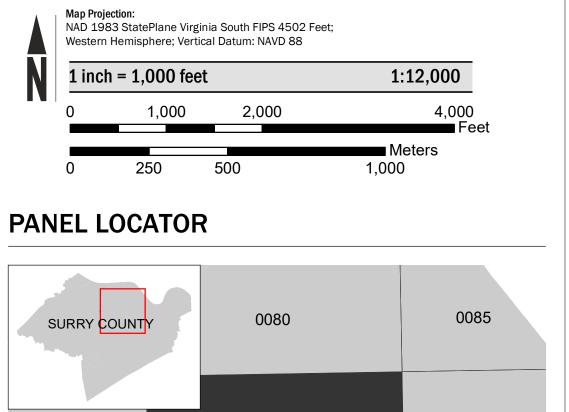
products, or the National Flood Insurance Program (NFIP) in general, please call the FEMA Map Information eXchange at 1-877-FEMA-MAP (1-877-336-2627) or visit the FEMA Flood

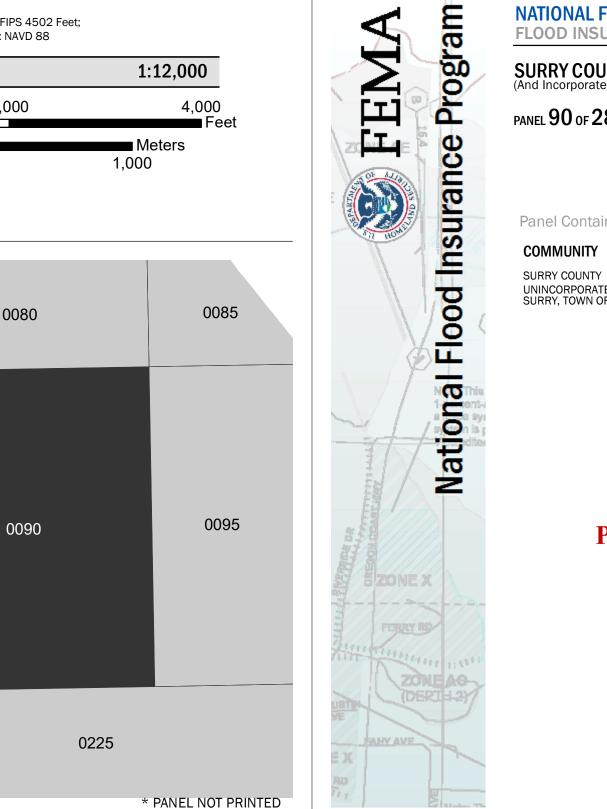
Many of these products can be ordered or obtained directly from the website.

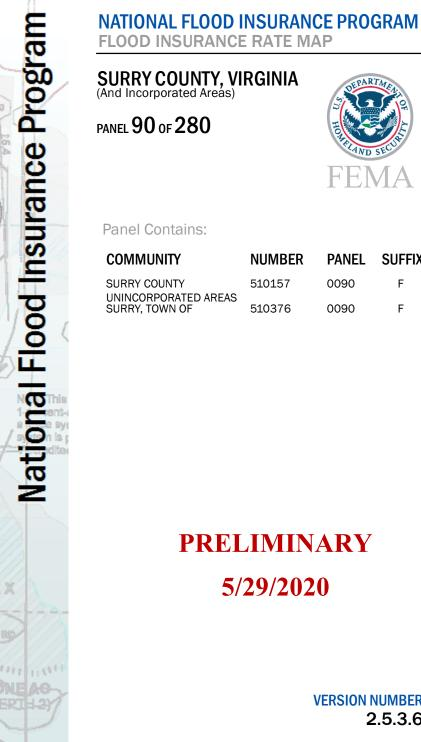
## SCALE

0070

0200







**VERSION NUMBER** 2.5.3.6 MAP NUMBER

FEMA

PANEL SUFFIX

F

0090

0090

NUMBER

510157

510376

51181C0090F

MAP REVISED