

³23^{000m}E

³24^{000m}E

For information and questions about this Flood Insurance Rate Map (FIRM), available products associated

with this FIRM, including historic versions, the current map date for each FIRM panel, how to order

Map Service Center website at https://msc.fema.gov. Available products may include previously

issued Letters of Map Change, a Flood Insurance Study Report, and/or digital versions of this map.

products, or the National Flood Insurance Program (NFIP) in general, please call the FEMA Map Information eXchange at 1-877-FEMA-MAP (1-877-336-2627) or visit the FEMA Flood

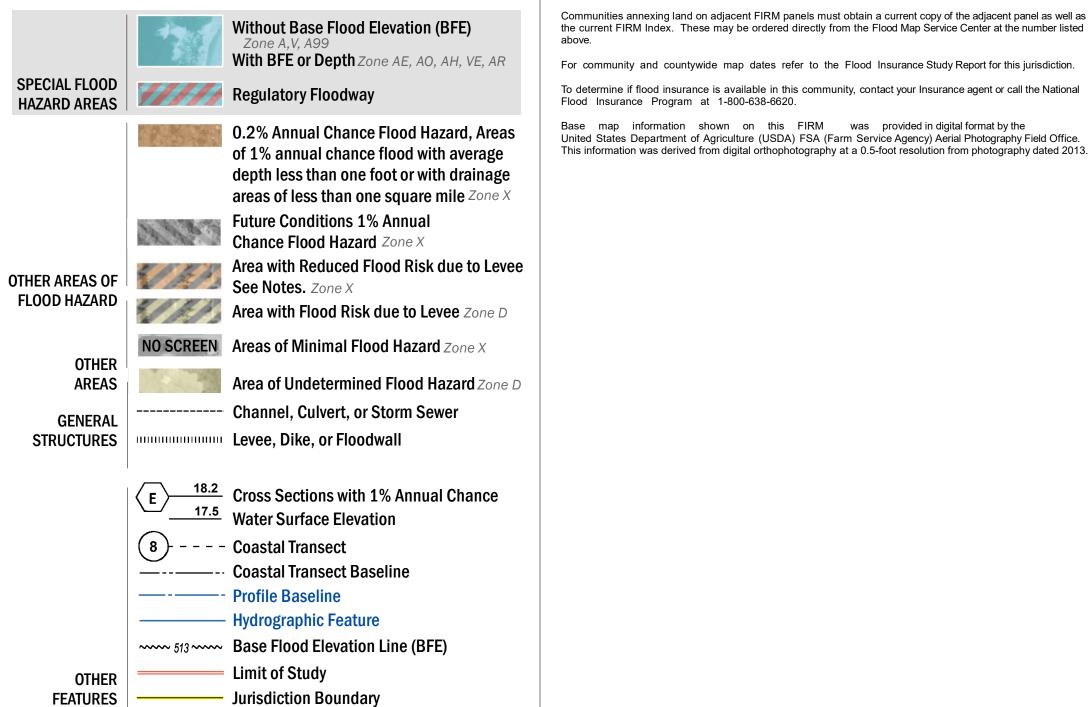
Many of these products can be ordered or obtained directly from the website.

NOTES TO USERS

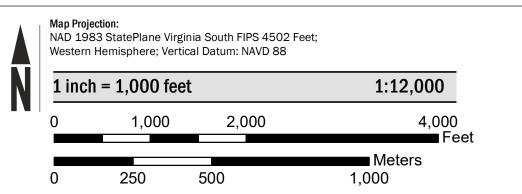
°25°° ‴Е

FLOOD HAZARD INFORMATION

SEE FIS REPORT FOR DETAILED LEGEND AND INDEX MAP FOR FIRM PANEL LAYOUT THE INFORMATION DEPICTED ON THIS MAP AND SUPPORTING **DOCUMENTATION ARE ALSO AVAILABLE IN DIGITAL FORMAT AT** HTTPS://MSC.FEMA.GOV

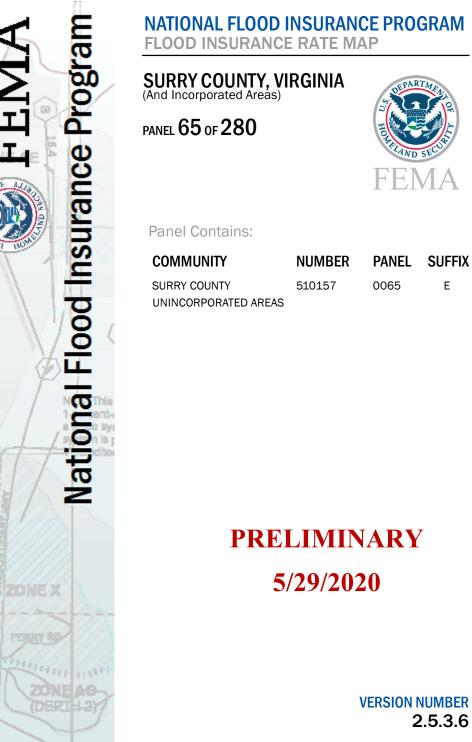


SCALE



PANEL LOCATOR





FEMA

MAP NUMBER 51181C0065E

FEMA

PANEL SUFFIX

Е

0065

MAP REVISED

2.5.3.6