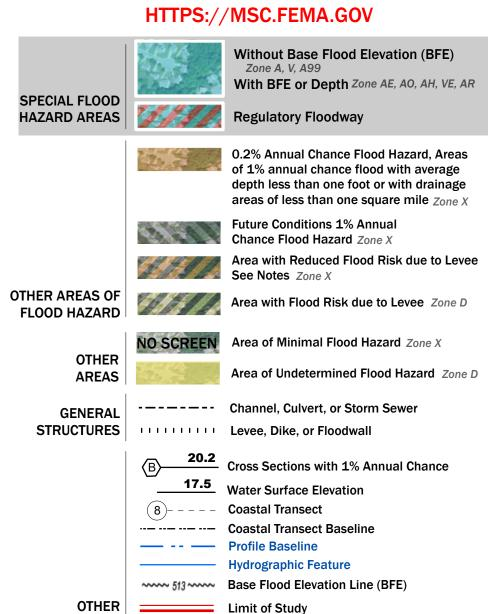
37° 28'7.53" N, 77° 28'7.51" W 37° 28'7.53" N, 77° 30'0.01" W S BELMONT ROAD **ZONE AÉ** ZONE AE PRIVATE ROAD ZONE AE ZONE AE ZONE AE ZONE AE ZONE AE ZONE AE ZONEAE ZONEAE **ZONE AE** ZONE AE ZONE AE ZONE AE ZONE AE 37° 26'15.03" N, 77° 28'7.51" W 77° 30'0.01" W FLOOD HAZARD INFORMATION **SCALE NOTES TO USERS** NATIONAL FLOOD INSURANCE PROGRAM National Flood Insurance Program For information and questions about this Flood Insurance Rate Map (FIRM), available effective flood hazard 1 inch = 500 feet 1:6,000 SEE FIS REPORT FOR DETAILED LEGEND AND INDEX MAP FOR FIRM PANEL LAYOUT FEMA information for your community, or the National Flood Insurance Program (NFIP) in general, please call the FEMA Mapping and Insurance Information eXchange at 1-877-FEMA-MAP (1-877-336-2627) or visit the FEMA Flood Map FLOOD INSURANCE RATE MAP THE INFORMATION DEPICTED ON THIS MAP AND SUPPORTING

DOCUMENTATION ARE ALSO AVAILABLE IN DIGITAL FORMAT AT



Jurisdiction Boundary

FEATURES

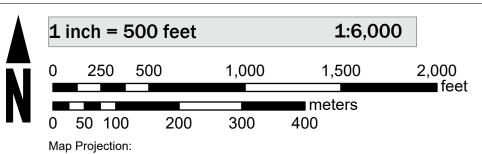
Service Center website at https://msc.fema.gov. Available products may include previously issued Letters of Map Change, a Flood Insurance Study Report, and/or digital versions of this map. Many of these products can be downloaded from the website. Communities annexing land on adjacent FIRM panels must obtain a current copy of the adjacent panel as well as the current FIRM Index. These may be acquired directly from the Flood Map Service Center at the website listed above.

For community and countywide map dates refer to the Flood Insurance Study Report for this jurisdiction. To determine if flood insurance is available in this community, contact your Insurance agent or call the National Flood Insurance Program at 1-800-638-6620.

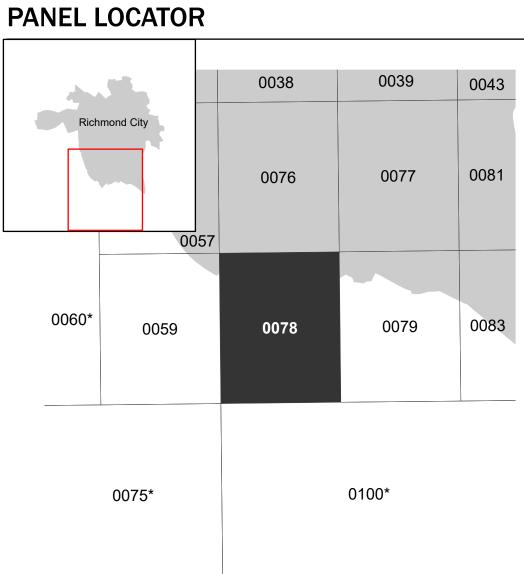
Basemap information shown on this FIRM was provided in digital format by the United States Geological Survey (USGS). The basemap shown is the USGS National Map: Orthoimagery. Last refreshed October, 2020.

This map complies with FEMA's standards for the use of digital flood maps if it is not void as described below. The basemap shown complies with FEMA's basemap accuracy standards. This map image is void if one or more of the following map elements do not appear: basemap imagery, flood zone labels, legend, scale bar, map creation date, community identifiers, FIRM panel number, and FIRM Issue Date or Effective Date.

Note: Some Special Flood Hazard Areas with elevations may not appear with elevation labels if the Base Flood Elevation or Cross-section line which communicates the elevation for the location appears on the adjacent panel. Please see the Panel Locator Diagram on this map panel to determine the adjacent panel and find the elevation feature there, or alternatively use the Flood Insurance Study report for detailed elevations by flood source.



NAD 1983 StatePlane Virginia South FIPS 4502 Feet Vertical Datum: NAVD88



RICHMOND CITY



Panel Contains:

VIRGINIA

COMMUNITY CITY OF RICHMOND

INDEPENDENT CITY

NUMBER PANEL SUFFIX

510129 0078 E

MAP NUMBER 5101290078E EFFECTIVE DATE **Prelim Issue Date: 02/02/2022**

*PANEL NOT PRINTED