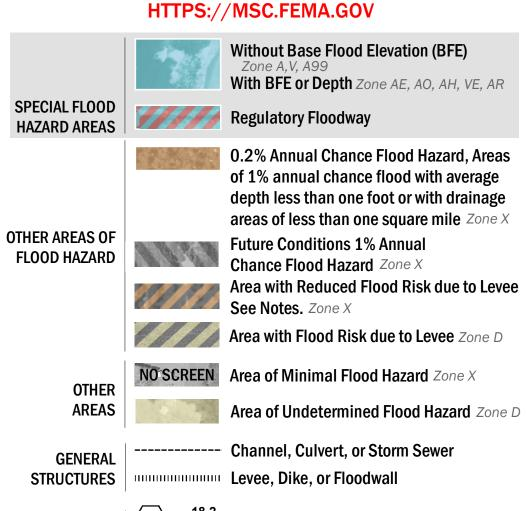


SEE FIS REPORT FOR ZONE DESCRIPTIONS AND INDEX MAP THE INFORMATION DEPICTED ON THIS MAP AND SUPPORTING **DOCUMENTATION ARE ALSO AVAILABLE IN DIGITAL FORMAT AT**



18.2 Cross Sections with 1% Annual Chance 17.5 Water Surface Elevation **Coastal Transect**

Coastal Transect Baseline — - Profile Baseline Hydrographic Feature ----- 513 ---- Base Flood Elevation Line (BFE) **Limit of Study Jurisdiction Boundary FEATURES**


OTHER

For information and questions about this Flood Insurance Rate Map (FIRM), available products associated with this FIRM, including historic versions, the current map date for each FIRM panel, how to order products, or the National Flood Insurance Program (NFIP) in general, please call the FEMA Map Information eXchange at 1-877-FEMA-MAP (1-877-336-2627) or visit the FEMA Flood Map Service Center website at https://msc.fema.gov. Available products may include previously issued Letters of Map Change, a Flood Insurance Study Report, and/or digital versions of this map. Many of these products can be ordered or obtained directly from the website.

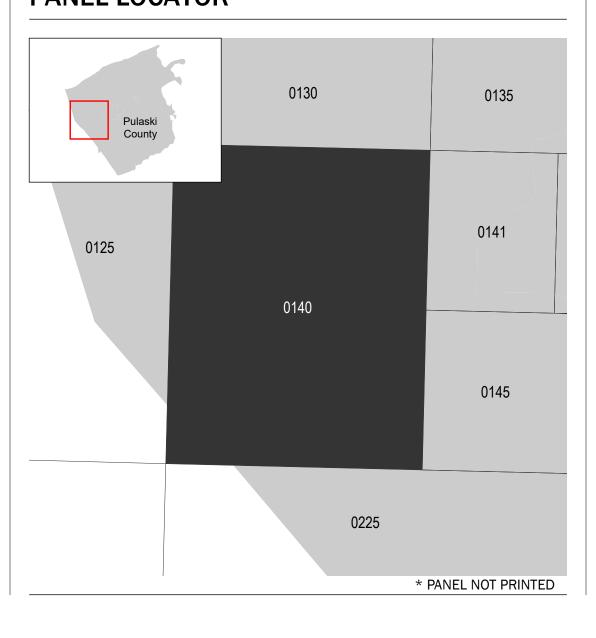
Communities annexing land on adjacent FIRM panels must obtain a current copy of the adjacent panel as well as the current FIRM Index. These may be ordered directly from the Flood Map Service Center at the number listed above. For community and countywide map dates refer to the Flood Insurance Study report for this jurisdiction. To determine if flood insurance is available in the community, contact your Insurance agent or call the National Flood Insurance Program at 1-800-638-6620.

Base map information shown on this FIRM was derived from multiple sources, including the United States Geological Survey, United States Census Bureau and the Virginia Geographic Information Network.

Orthophotography dated 2016 was provided in digital format at a 1-meter resolution by the United States Department of Agriculture - Farm Service Agency - Aerial Field Office (USDA_FSA_APFO).



PANEL LOCATOR



NATIONAL FLOOD INSURANCE PROGRAM

PULASKI COUNTY, VIRGINIA and Incorporated Areas PANEL 140 of 275

FLOOD INSURANCE RATE MAP



Panel Contains:

FEMA

SZONEX

National Flood Insurance Program

COMMUNITY

NUMBER PANEL SUFFIX PULASKI COUNTY 510125 0140

> **PRELIMINARY** 1/31/2020

VERSION NUMBER 2.4.3.5 **MAP NUMBER** 51155C0140H MAP REVISED