

37° 48'45.04" N, 78° 41'15.01" W

37° 46'52.53" N, 78° 43'7.51" W

37° 46'52.53" N, 78° 41'15.01" W

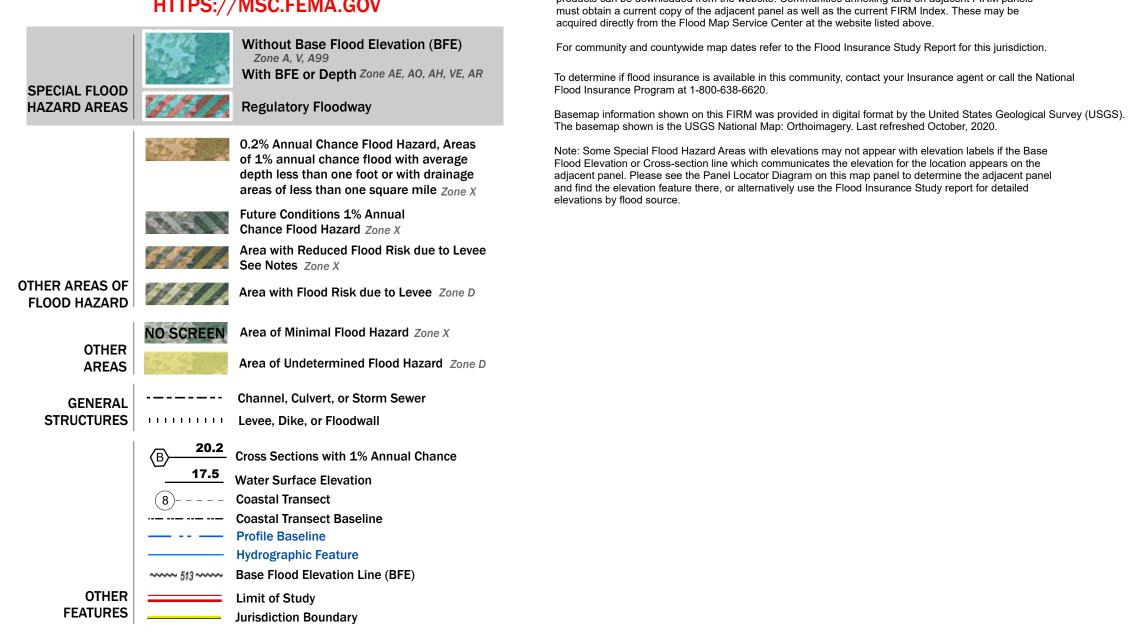
FLOOD HAZARD INFORMATION

NOTES TO USERS

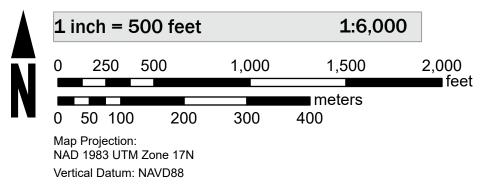
For information and questions about this Flood Insurance Rate Map (FIRM), available effective flood hazard

information for your community, or the National Flood Insurance Program (NFIP) in general, please call the FEMA Mapping and Insurance Information eXchange at 1-877-FEMA-MAP (1-877-336-2627) or visit the FEMA Flood Map Service Center website at https://msc.fema.gov. Available products may include previously issued Letters of Map Change, a Flood Insurance Study Report, and/or digital versions of this map. Many of these products can be downloaded from the website. Communities annexing land on adjacent FIRM panels

SEE FIS REPORT FOR DETAILED LEGEND AND INDEX MAP FOR FIRM PANEL LAYOUT THE INFORMATION DEPICTED ON THIS MAP AND SUPPORTING DOCUMENTATION ARE ALSO AVAILABLE IN DIGITAL FORMAT AT HTTPS://MSC.FEMA.GOV

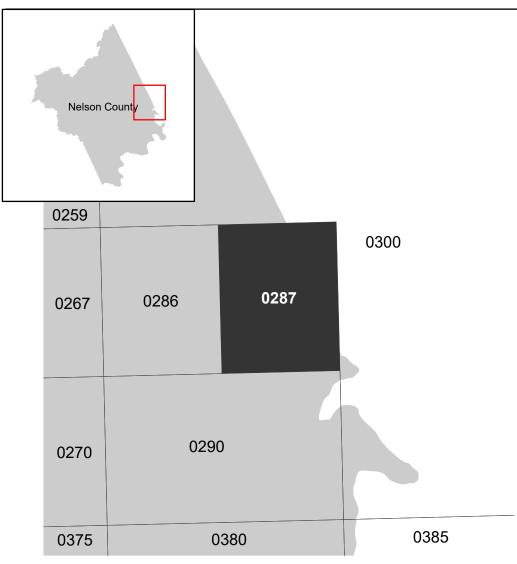


SCALE



78°42'0"W

PANEL LOCATOR



NATIONAL FLOOD INSURANCE PROGRAM National Flood Insurance Program **FEMA** FLOOD INSURANCE RATE MAP **NELSON COUNTY** VIRGINIA ALL JURISDICTIONS **Panel Contains:** COMMUNITY NUMBER PANEL SUFFIX NELSON COUNTY 510102 UNINCORPORATED AREAS

MAP NUMBER 51125C0287C EFFECTIVE DATE Prelim Issue Date: 06/30/2023

0287 C