

## 79°2'0"W **FLOOD HAZARD INFORMATION**

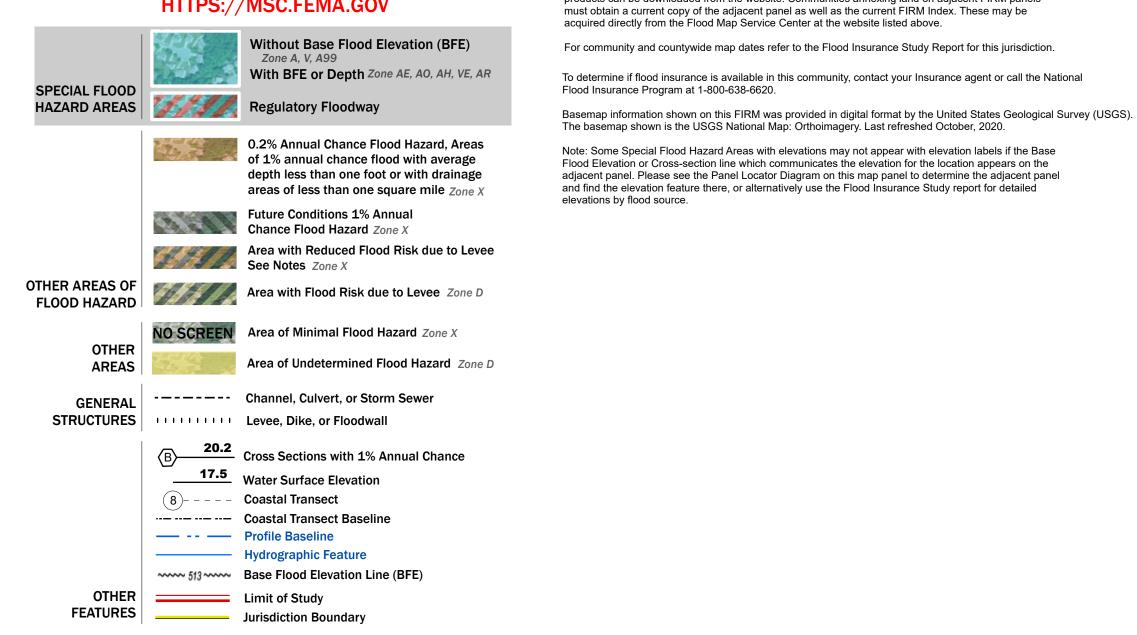
## **NOTES TO USERS**

For information and questions about this Flood Insurance Rate Map (FIRM), available effective flood hazard

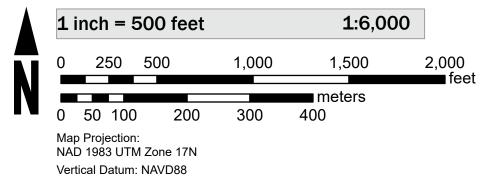
Service Center website at https://msc.fema.gov. Available products may include previously issued Letters of Map Change, a Flood Insurance Study Report, and/or digital versions of this map. Many of these products can be downloaded from the website. Communities annexing land on adjacent FIRM panels

information for your community, or the National Flood Insurance Program (NFIP) in general, please call the FEMA Mapping and Insurance Information eXchange at 1-877-FEMA-MAP (1-877-336-2627) or visit the FEMA Flood Map

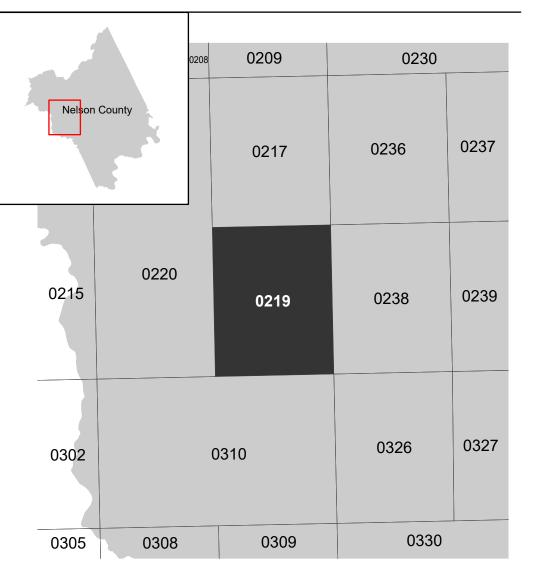
SEE FIS REPORT FOR DETAILED LEGEND AND INDEX MAP FOR FIRM PANEL LAYOUT THE INFORMATION DEPICTED ON THIS MAP AND SUPPORTING DOCUMENTATION ARE ALSO AVAILABLE IN DIGITAL FORMAT AT HTTPS://MSC.FEMA.GOV



## SCALE



## PANEL LOCATOR



79°0'0"W NATIONAL FLOOD INSURANCE PROGRAM National Flood Insurance Program **FEMA** FLOOD INSURANCE RATE MAP **NELSON COUNTY** VIRGINIA ALL JURISDICTIONS **Panel Contains:** COMMUNITY NUMBER PANEL SUFFIX NELSON COUNTY UNINCORPORATED AREAS Prelim Issue Date: 06/30/2023



MAP NUMBER 51125C0219C EFFECTIVE DATE

510102 0219 C