

78°10'0"W

36° 48'45.03" N, 78° 9'22.51" W

FLOOD HAZARD INFORMATION

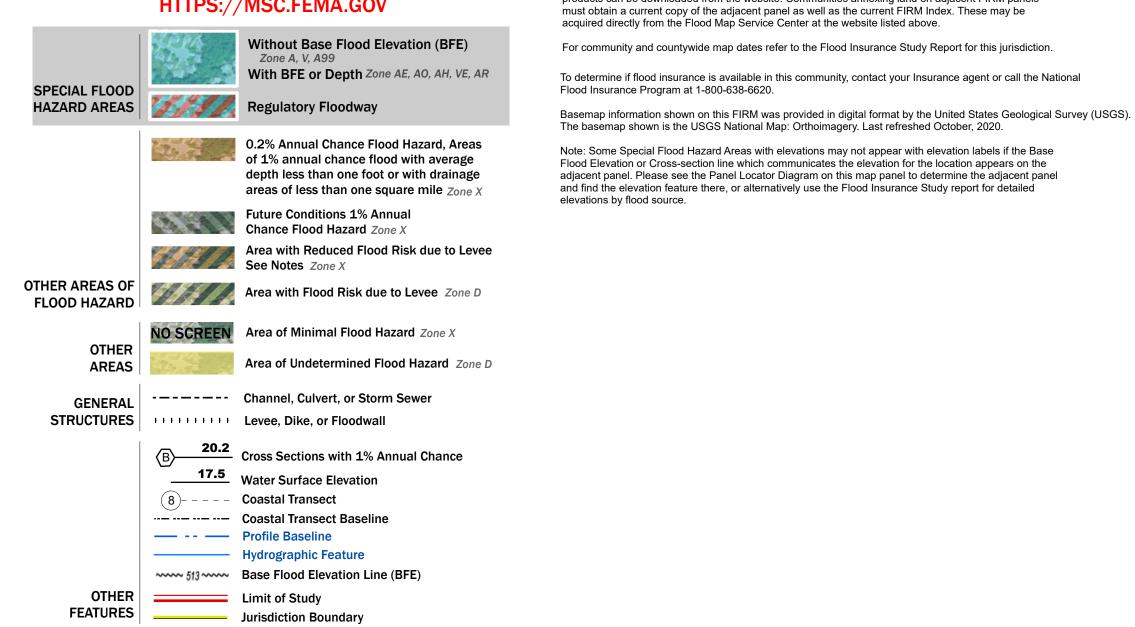
NOTES TO USERS

For information and questions about this Flood Insurance Rate Map (FIRM), available effective flood hazard


Service Center website at https://msc.fema.gov. Available products may include previously issued Letters of Map Change, a Flood Insurance Study Report, and/or digital versions of this map. Many of these products can be downloaded from the website. Communities annexing land on adjacent FIRM panels

information for your community, or the National Flood Insurance Program (NFIP) in general, please call the FEMA Mapping and Insurance Information eXchange at 1-877-FEMA-MAP (1-877-336-2627) or visit the FEMA Flood Map

SEE FIS REPORT FOR DETAILED LEGEND AND INDEX MAP FOR FIRM PANEL LAYOUT THE INFORMATION DEPICTED ON THIS MAP AND SUPPORTING DOCUMENTATION ARE ALSO AVAILABLE IN DIGITAL FORMAT AT HTTPS://MSC.FEMA.GOV

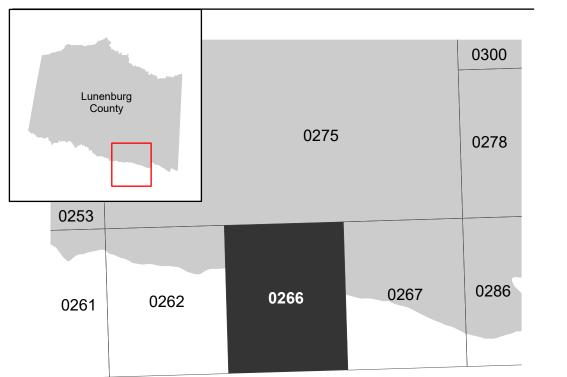


SCALE



78°10'0"W

PANEL LOCATOR



NATIONAL FLOOD INSURANCE PROGRAM National Flood Insurance Program **FEMA** FLOOD INSURANCE RATE MAP LUNENBURG COUNTY VIRGINIA AND INCORPORATED AREAS **Panel Contains:** COMMUNITY LUNENBURG COUNTY UNINCORPORATED AREAS



0266 C

NUMBER PANEL SUFFIX 510309

36° 46'52.53" N, 78° 9'22.51" W

MAP NUMBER 51111C0266C EFFECTIVE DATE Prelim Issue Date: 05/18/2023