

77°42'0"W

37° 43'7.53" N, 77° 43'7.51" W

37° 41'15.03" N, 77° 43'7.51" W

#### AE

**FEMA** 

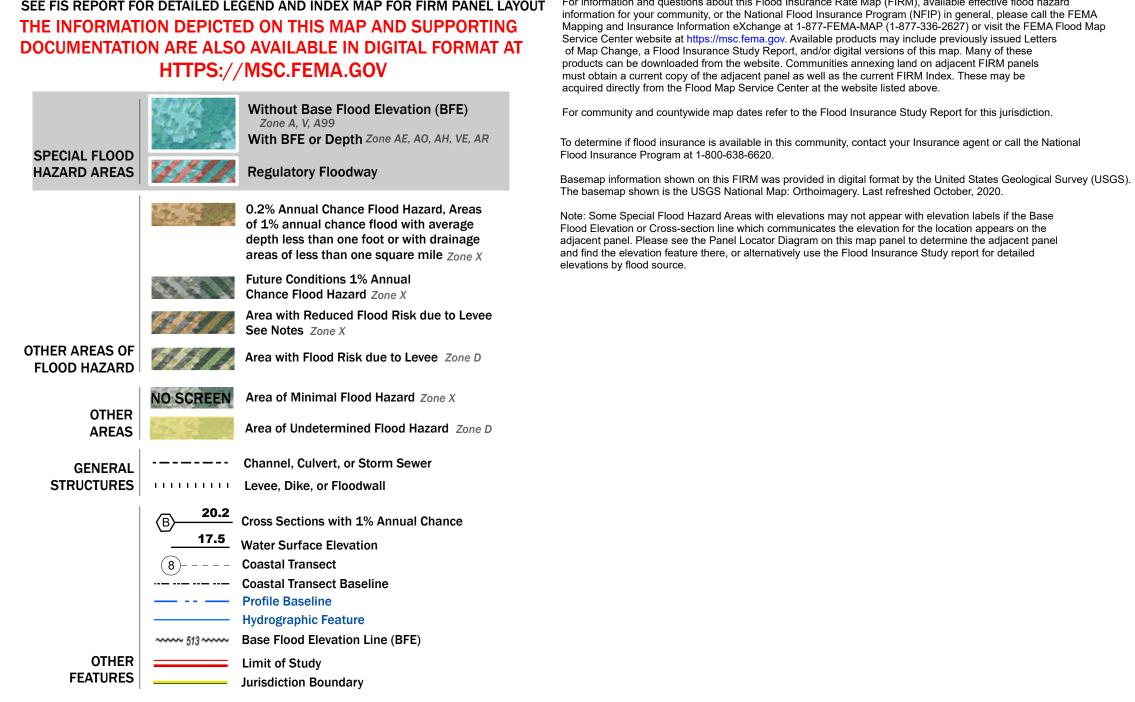
37° 41'15.03" N, 77° 41'15.01" W

**FLOOD HAZARD INFORMATION** 

## **NOTES TO USERS**

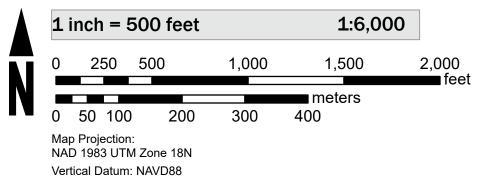
For information and questions about this Flood Insurance Rate Map (FIRM), available effective flood hazard

SEE FIS REPORT FOR DETAILED LEGEND AND INDEX MAP FOR FIRM PANEL LAYOUT THE INFORMATION DEPICTED ON THIS MAP AND SUPPORTING DOCUMENTATION ARE ALSO AVAILABLE IN DIGITAL FORMAT AT HTTPS://MSC.FEMA.GOV



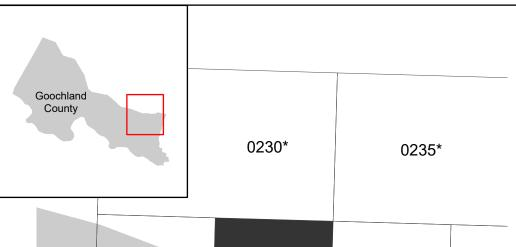
# SCALE

77°42'0"W



### PANEL LOCATOR

0238



0239

## 0225 0228 0229 0233 0234 0236 0237 0241 0242 0220

0243

0244

\*PANEL NOT PRINTED

National Flood Insurance Program FLOOD INSURANCE RATE MAP **GOOCHLAND COUNTY** VIRGINIA ALL JURISDICTIONS



### **Panel Contains:**

COMMUNITY NUMBER PANEL SUFFIX GOOCHLAND COUNTY 510072 0229 C UNINCORPORATED AREAS

NATIONAL FLOOD INSURANCE PROGRAM

MAP NUMBER 51075C0229C EFFECTIVE DATE Prelim Issue Date: 05/24/2022