

11805000 FT

NOTES TO USERS

For information and questions about this Flood Insurance Rate Map (FIRM), available products associated

with this FIRM, including historic versions, the current map date for each FIRM panel, how to order

products, or the National Flood Insurance Program (NFIP) in general, please call the FEMA Map Information eXchange at 1-877-FEMA-MAP (1-877-336-2627) or visit the FEMA Flood

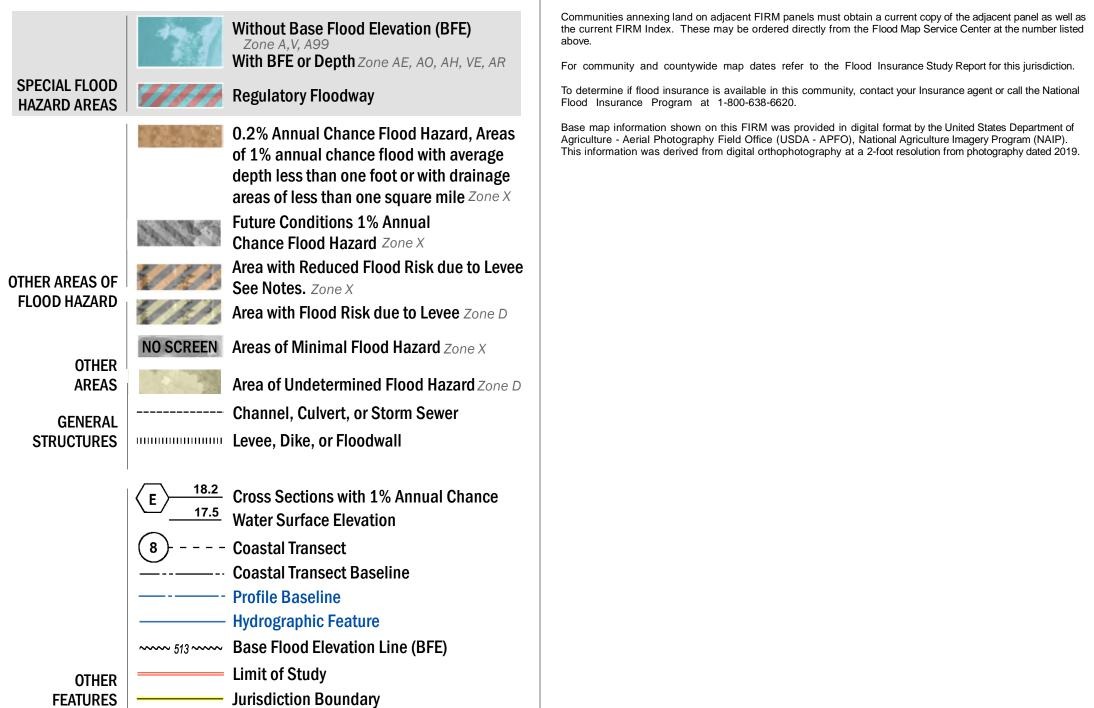
Map Service Center website at https://msc.fema.gov. Available products may include previously

issued Letters of Map Change, a Flood Insurance Study Report, and/or digital versions of this map.

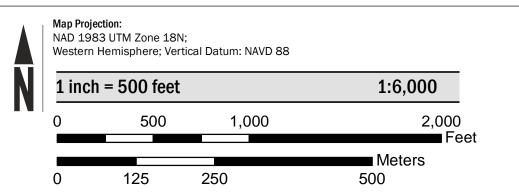
Many of these products can be ordered or obtained directly from the website.

11810000 FT

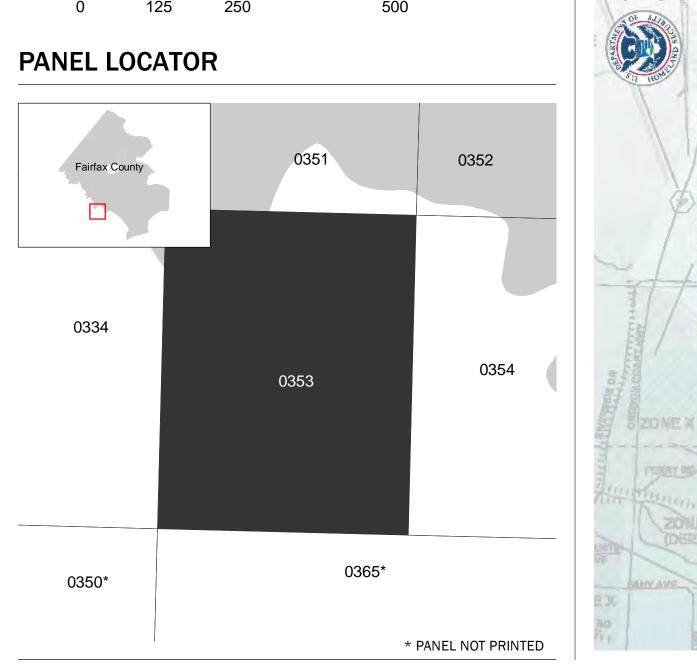
SEE FIS REPORT FOR DETAILED LEGEND AND INDEX MAP FOR FIRM PANEL LAYOUT THE INFORMATION DEPICTED ON THIS MAP AND SUPPORTING **DOCUMENTATION ARE ALSO AVAILABLE IN DIGITAL FORMAT AT** HTTPS://MSC.FEMA.GOV



SCALE



PANEL LOCATOR



National Flood Insurance Program NATIONAL FLOOD INSURANCE PROGRAM FLOOD INSURANCE RATE MAP FAIRFAX COUNTY, VIRGINIA And Incorporated Areas PANEL 353 of 450Panel Contains: COMMUNITY FAIRFAX COUNTY



F

NUMBER PANEL SUFFIX 515525 0353

PRELIMINARY 4/30/2021

VERSION NUMBER 2.6.4.6

MAP NUMBER 51059C0353F

MAP REVISED

77° 20' 37.5"

FEMA