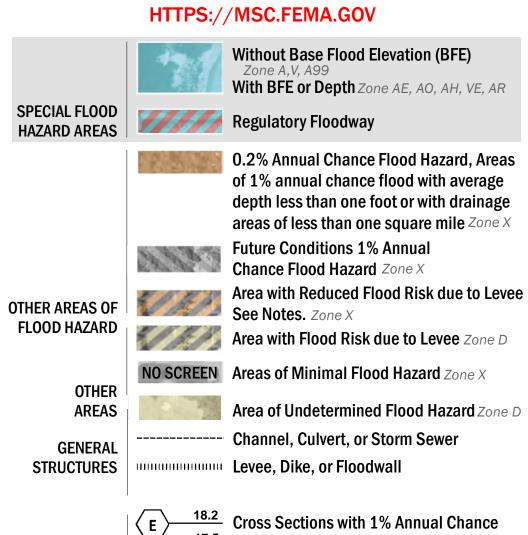


THE INFORMATION DEPICTED ON THIS MAP AND SUPPORTING DOCUMENTATION ARE ALSO AVAILABLE IN DIGITAL FORMAT AT



17.5 Water Surface Elevation

**Coastal Transect** 

—- Profile Baseline

**Coastal Transect Baseline** 

- Hydrographic Feature

**Jurisdiction Boundary** 

----- 513 ---- Base Flood Elevation Line (BFE)

Limit of Study

OTHER

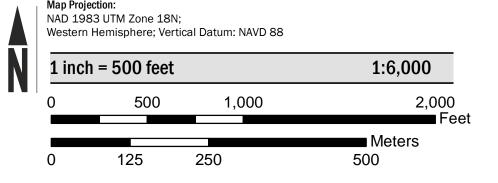
**FEATURES** 

products, or the National Flood Insurance Program (NFIP) in general, please call the FEMA Map Information eXchange at 1-877-FEMA-MAP (1-877-336-2627) or visit the FEMA Flood Map Service Center website at https://msc.fema.gov. Available products may include previously issued Letters of Map Change, a Flood Insurance Study Report, and/or digital versions of this map. Many of these products can be ordered or obtained directly from the website.

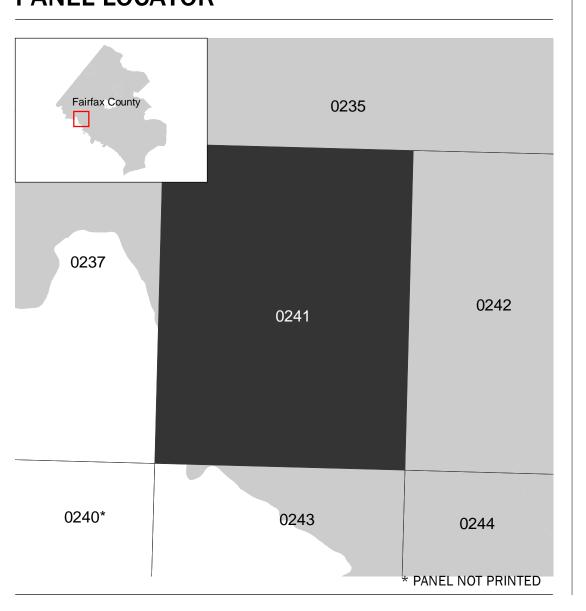
Communities annexing land on adjacent FIRM panels must obtain a current copy of the adjacent panel as well as the current FIRM Index. These may be ordered directly from the Flood Map Service Center at the number listed

For community and countywide map dates refer to the Flood Insurance Study Report for this jurisdiction. To determine if flood insurance is available in this community, contact your Insurance agent or call the National Flood Insurance Program at 1-800-638-6620.

Base map information shown on this FIRM was provided in digital format by the United States Department of Agriculture - Aerial Photography Field Office (USDA - APFO), National Agriculture Imagery Program (NAIP). This information was derived from digital orthophotography at a 2-foot resolution from photography dated 2019.



## PANEL LOCATOR



## FLOOD INSURANCE RATE MAP

FAIRFAX COUNTY, VIRGINIA And Incorporated Areas





Panel Contains:



SIZONE X

NUMBER PANEL SUFFIX 515525 0241

**PRELIMINARY** 4/30/2021

> **VERSION NUMBER** 2.6.4.6 **MAP NUMBER** 51059C0241F **MAP REVISED**