

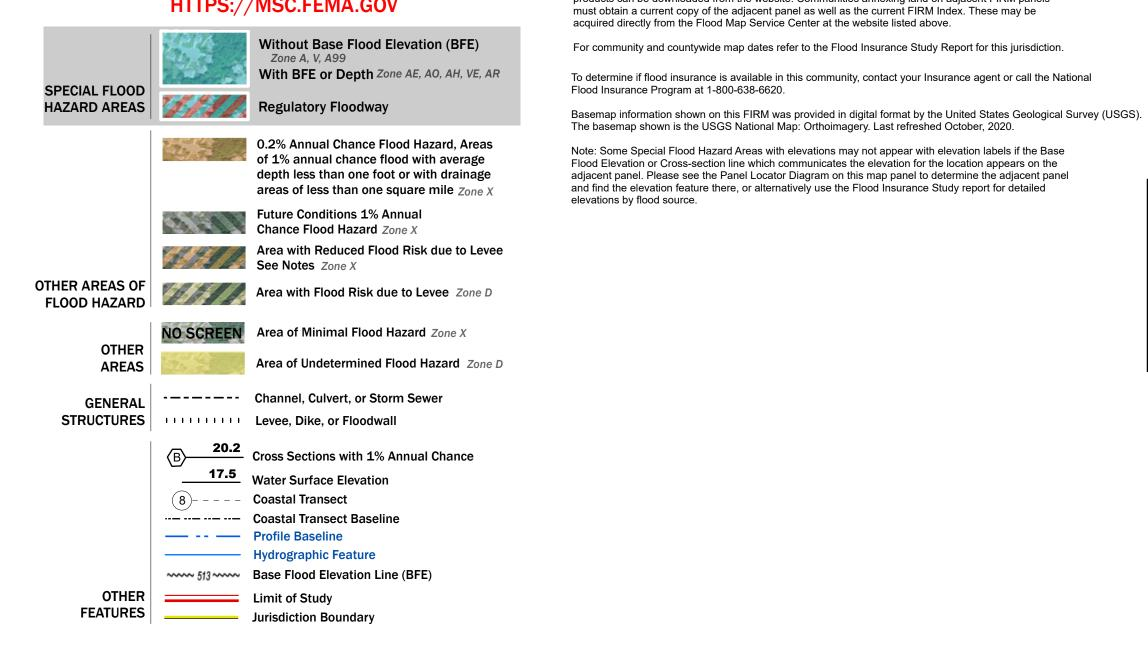
## **FLOOD HAZARD INFORMATION**

# **NOTES TO USERS**


For information and questions about this Flood Insurance Rate Map (FIRM), available effective flood hazard

information for your community, or the National Flood Insurance Program (NFIP) in general, please call the FEMA Mapping and Insurance Information eXchange at 1-877-FEMA-MAP (1-877-336-2627) or visit the FEMA Flood Map Service Center website at https://msc.fema.gov. Available products may include previously issued Letters of Map Change, a Flood Insurance Study Report, and/or digital versions of this map. Many of these products can be downloaded from the website. Communities annexing land on adjacent FIRM panels

SEE FIS REPORT FOR DETAILED LEGEND AND INDEX MAP FOR FIRM PANEL LAYOUT THE INFORMATION DEPICTED ON THIS MAP AND SUPPORTING DOCUMENTATION ARE ALSO AVAILABLE IN DIGITAL FORMAT AT HTTPS://MSC.FEMA.GOV



## SCALE

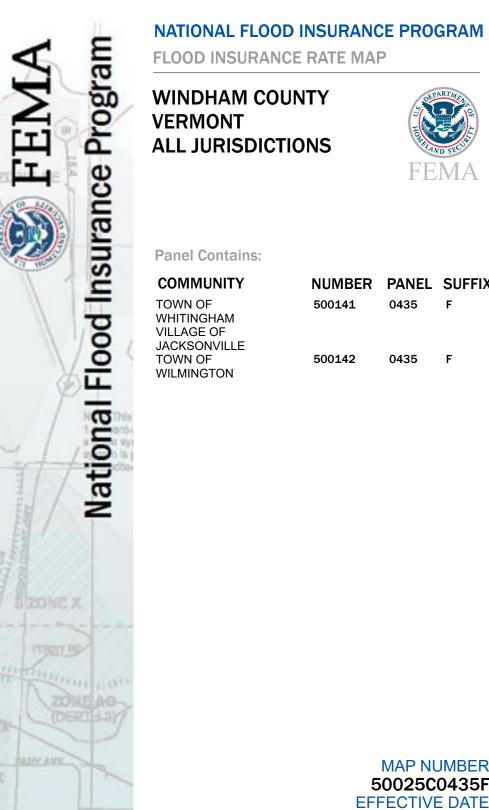


72°54'0"W

#### PANEL LOCATOR

		0316	0317	0336	0337	
Windham County	0315	0318	0319	0338	0339	0345
		0431	0432	0451	0452	0456

	043	35	04	55	0460	
	04		04		0470	
*PANEL NOT PRINTED						



PANEL SUFFIX

0435 F

0435 F



UNITY	NUMBER
)F	500141
GHAM	
OF	
NVILLE	
)F	500142
STON	

MAP NUMBER 50025C0435F EFFECTIVE DATE Prelim Issue Date: 11/13/2023