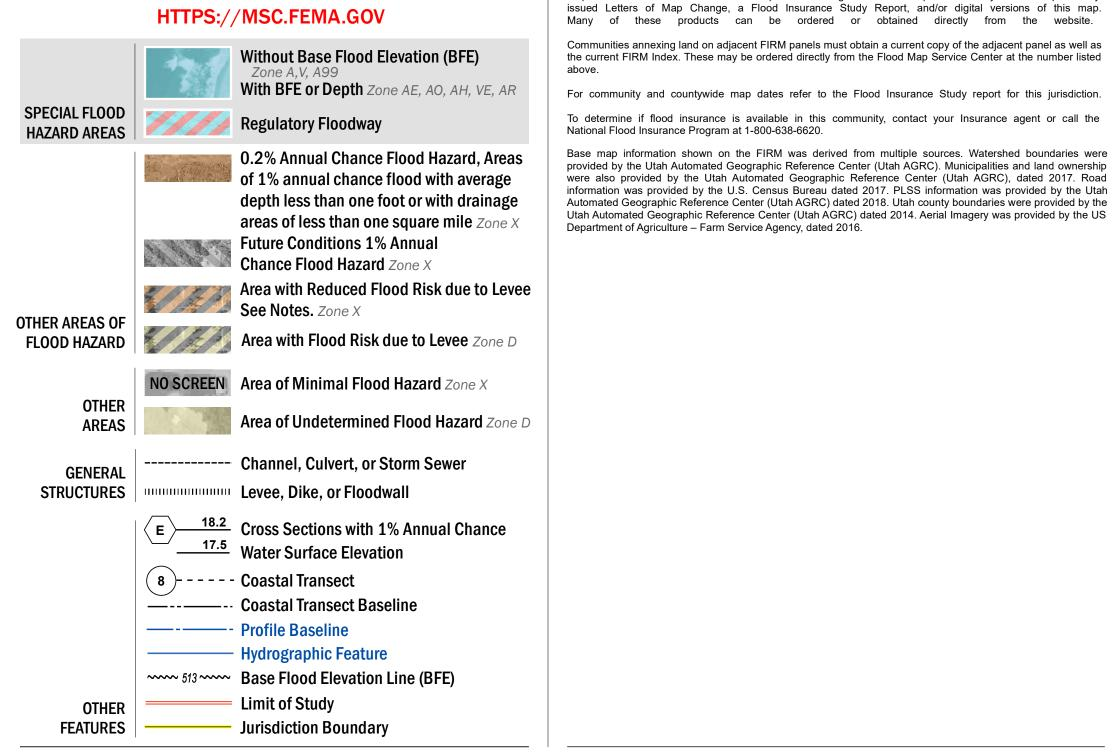



FLOOD HAZARD INFORMATION

SEE FIS REPORT FOR DETAILED LEGEND AND INDEX MAP FOR FIRM PANEL LAYOUT THE INFORMATION DEPICTED ON THIS MAP AND SUPPORTING DOCUMENTATION ARE ALSO AVAILABLE IN DIGITAL FORMAT AT

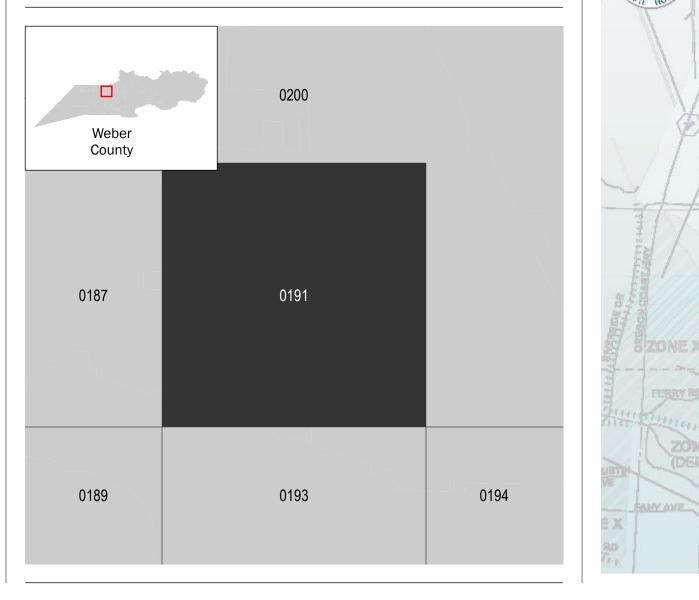


NOTES TO USERS

SCALE



PANEL LOCATOR





FEMA

VERSION NUMBER 2.6.3.6 MAP NUMBER

49057C0191G

FENA

G

G

G

G

MAP REVISED