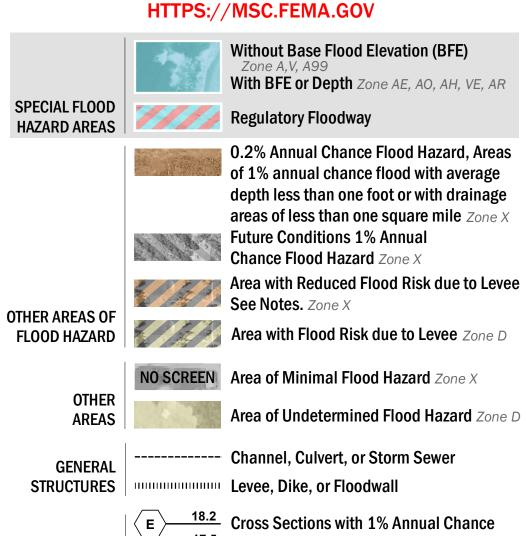


SEE FIS REPORT FOR DETAILED LEGEND AND INDEX MAP FOR FIRM PANEL LAYOUT THE INFORMATION DEPICTED ON THIS MAP AND SUPPORTING **DOCUMENTATION ARE ALSO AVAILABLE IN DIGITAL FORMAT AT**



17.5 Water Surface Elevation

Hydrographic Feature

Jurisdiction Boundary

Base Flood Elevation Line (BFE)

Limit of Study

—--- Coastal Transect Baseline

8 ---- Coastal Transect

--------- Profile Baseline

OTHER


FEATURES

For information and questions about this Flood Insurance Rate Map (FIRM), available products associated with this FIRM, including historic versions, the current map date for each FIRM panel, how to order products, or the National Flood Insurance Program (NFIP) in general, please call the FEMA Mapping and Insurance eXchange at 1-877-FEMA-MAP (1-877-336-2627) or visit the FEMA Flood Map Service Center website at https://msc.fema.gov. Available products may include previously issued Letters of Map Change, a Flood Insurance Study Report, and/or digital versions of this map. Many of these products can be ordered or obtained directly from the website.

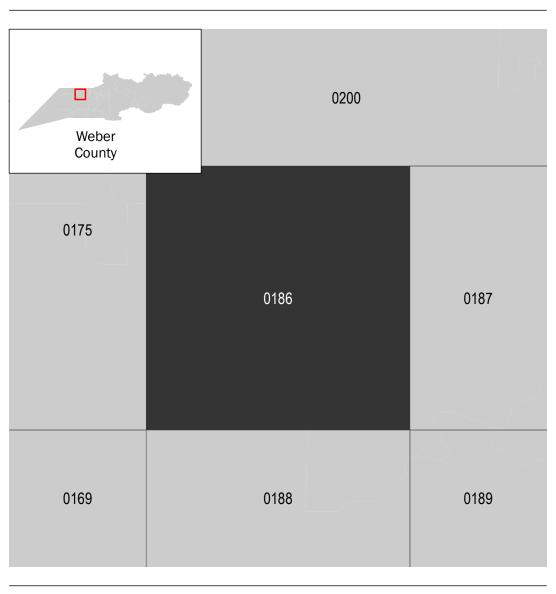
Communities annexing land on adjacent FIRM panels must obtain a current copy of the adjacent panel as well as the current FIRM Index. These may be ordered directly from the Flood Map Service Center at the number listed

For community and countywide map dates refer to the Flood Insurance Study report for this jurisdiction. To determine if flood insurance is available in this community, contact your Insurance agent or call the National Flood Insurance Program at 1-800-638-6620.

Base map information shown on the FIRM was derived from multiple sources. Watershed boundaries were provided by the Utah Automated Geographic Reference Center (Utah AGRC). Municipalities and land ownership were also provided by the Utah Automated Geographic Reference Center (Utah AGRC), dated 2017. Road information was provided by the U.S. Census Bureau dated 2017. PLSS information was provided by the Utah Automated Geographic Reference Center (Utah AGRC) dated 2018. Utah county boundaries were provided by the Utah Automated Geographic Reference Center (Utah AGRC) dated 2014. Aerial Imagery was provided by the US Department of Agriculture – Farm Service Agency, dated 2016.



PANEL LOCATOR



NATIONAL FLOOD INSURANCE PROGRAM FLOOD INSURANCE RATE MAP

Weber County and Incorporated Areas PANEL **186** of **600**



Panel Contains:

SZONEX

COMMUNITY NUMBER PANEL SUFFIX PLAIN CITY, CITY OF 490217 WEBER COUNTY 490187 0186

> **PRELIMINARY APRIL 21, 2021**

> > **VERSION NUMBER** 2.6.3.6 **MAP NUMBER** 49057C0186G

> > > **MAP REVISED**