

## **FLOOD HAZARD INFORMATION**

FEATURES

## **NOTES TO USERS**

For information and questions about this Flood Insurance Rate Map (FIRM), available products associated

with this FIRM, including historic versions, the current map date for each FIRM panel, how to order

products, or the National Flood Insurance Program (NFIP) in general, please call the

FEMA Map Information eXchange at 1-877-FEMA-MAP (1-877-336-2627) or visit the FEMA Flood

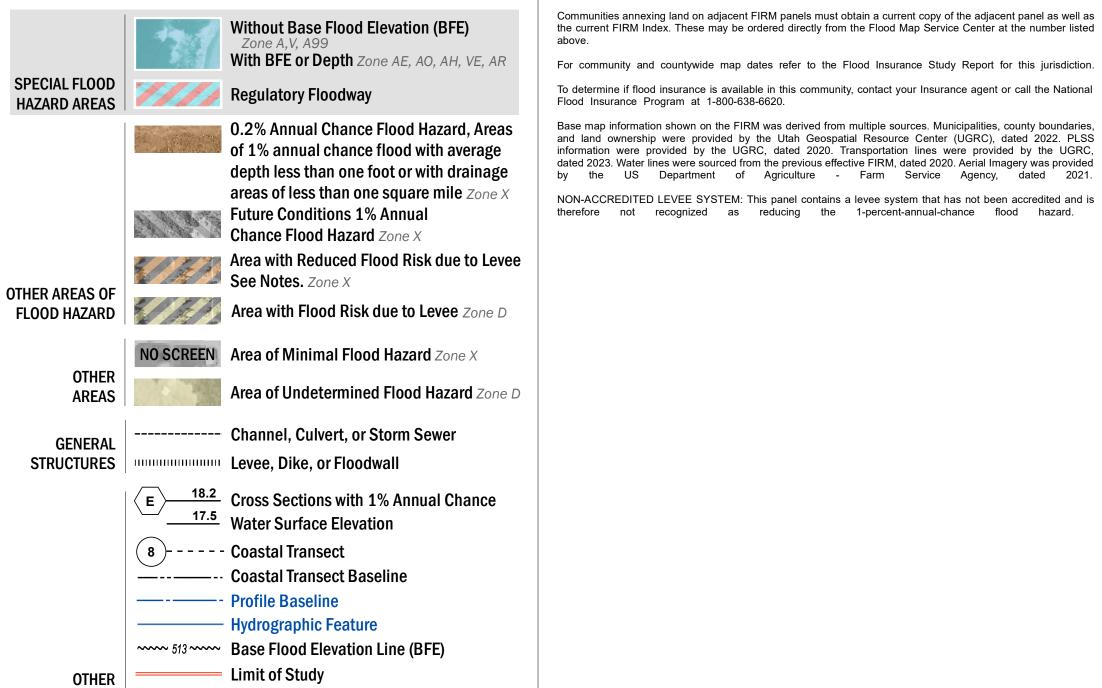
Map Service Center website at https://msc.fema.gov. Available products may include previously

issued Letters of Map Change, a Flood Insurance Study Report, and/or digital versions of this map.


Many of these products can be ordered or obtained directly from the website.

SEE FIS REPORT FOR DETAILED LEGEND AND INDEX MAP FOR FIRM PANEL LAYOUT THE INFORMATION DEPICTED ON THIS MAP AND SUPPORTING DOCUMENTATION ARE ALSO AVAILABLE IN DIGITAL FORMAT AT HTTPS://MSC.FEMA.GOV

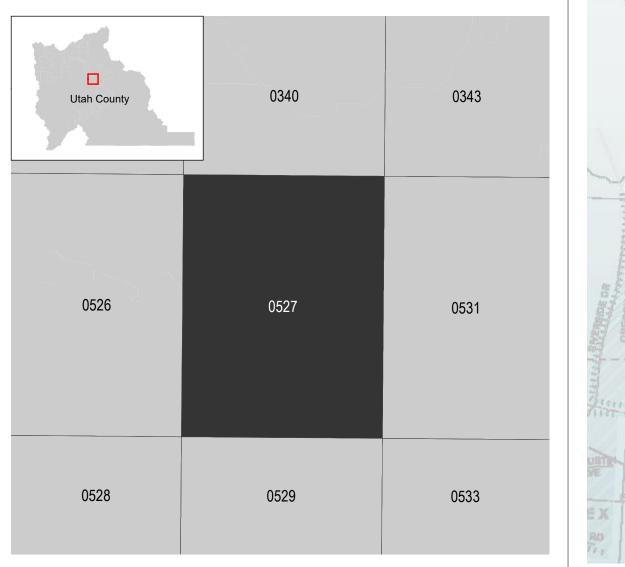
Jurisdiction Boundary



## SCALE



## PANEL LOCATOR



National Flood Insurance Program NATIONAL FLOOD INSURANCE PROGRAM FLOOD INSURANCE RATE MAP UTAH COUNTY, UTAH and Incorporated Areas PANEL 527 OF 1450 Panel Contains: COMMUNITY NUMBER UTAH COUNTY 495517 PROVO, CITY OF 490159 - - -

FEMA



**PRELIMINARY** 06/20/2024

> **VERSION NUMBER** 2.8.5.6

MAP NUMBER 49049C0527G

MAP REVISED