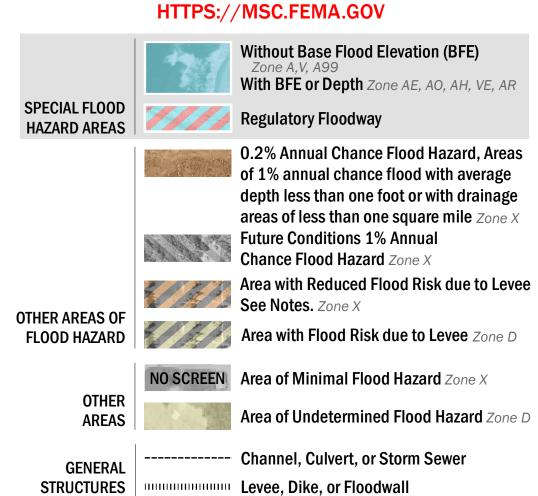


FLOOD HAZARD INFORMATION

SEE FIS REPORT FOR DETAILED LEGEND AND INDEX MAP FOR FIRM PANEL LAYOUT THE INFORMATION DEPICTED ON THIS MAP AND SUPPORTING DOCUMENTATION ARE ALSO AVAILABLE IN DIGITAL FORMAT AT



18.2 Cross Sections with 1% Annual Chance

17.5 Water Surface Elevation

Hydrographic Feature

Jurisdiction Boundary

Base Flood Elevation Line (BFE)

Limit of Study

—--- Coastal Transect Baseline

(8)----- Coastal Transect

---------- Profile Baseline

OTHER

FEATURES


For information and questions about this Flood Insurance Rate Map (FIRM), available products associated with this FIRM, including historic versions, the current map date for each FIRM panel, how to order products, or the National Flood Insurance Program (NFIP) in general, please call the FEMA Map Information eXchange at 1-877-FEMA-MAP (1-877-336-2627) or visit the FEMA Flood Map Service Center website at https://msc.fema.gov. Available products may include previously issued Letters of Map Change, a Flood Insurance Study Report, and/or digital versions of this map. Many of these products can be ordered or obtained directly from the website.

Communities annexing land on adjacent FIRM panels must obtain a current copy of the adjacent panel as well as the current FIRM Index. These may be ordered directly from the Flood Map Service Center at the number listed

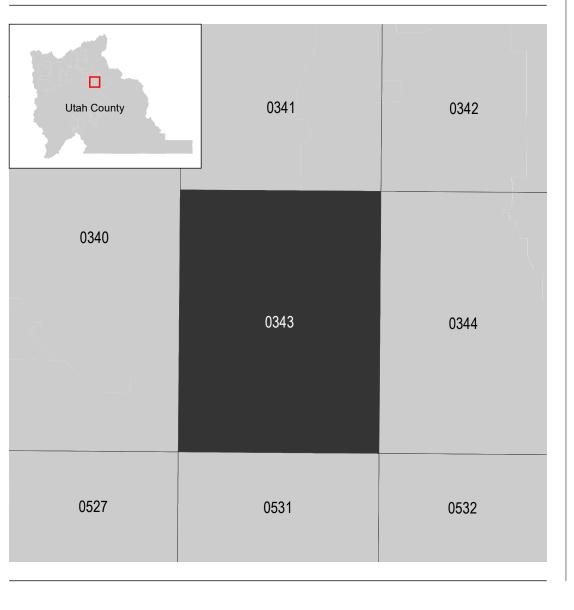
For community and countywide map dates refer to the Flood Insurance Study Report for this jurisdiction. To determine if flood insurance is available in this community, contact your Insurance agent or call the National Flood Insurance Program at 1-800-638-6620.

Base map information shown on the FIRM was derived from multiple sources. Municipalities, county boundaries, and land ownership were provided by the Utah Geospatial Resource Center (UGRC), dated 2022 PLSS information were provided by the UGRC, dated 2020. Transportation lines were provided by the UGRC, dated 2023. Water lines were sourced from the previous effective FIRM, dated 2020. Aerial Imagery was provided by the US Department of Agriculture - Farm Service Agency, dated 2021.

NON-ACCREDITED LEVEE SYSTEM: This panel contains a levee system that has not been accredited and is therefore not recognized as reducing the 1-percent-annual-chance flood hazard.



PANEL LOCATOR



National Flood Insurance Program NATIONAL FLOOD INSURANCE PROGRAM FLOOD INSURANCE RATE MAP **UTAH COUNTY, UTAH**

PANEL 343 OF 1450

SZONEX

PANEL SUFFIX

Panel Contains: COMMUNITY NUMBER OREM, CITY OF 490216 0343 PROVO, CITY OF 490159 0343

PRELIMINARY

06/20/2024

VERSION NUMBER 2.8.5.6 **MAP NUMBER** 49049C0343G **MAP REVISED**