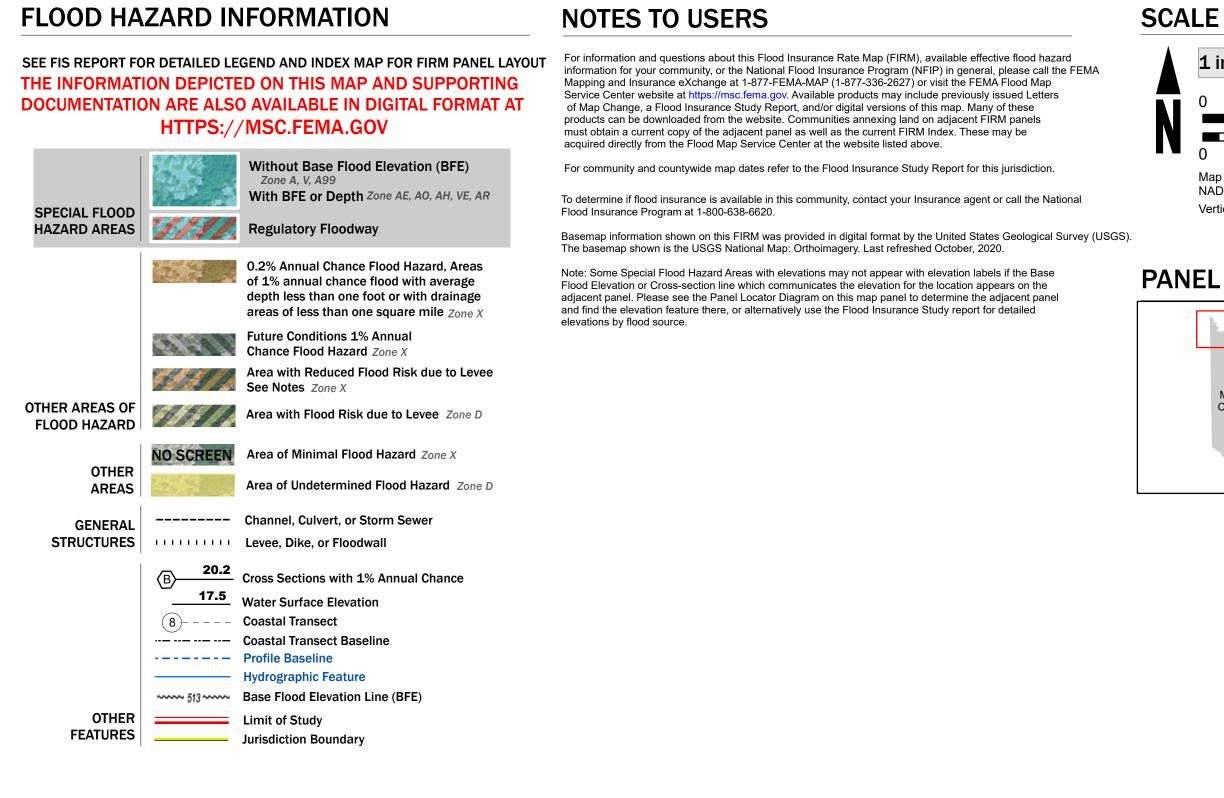



94°48'0"W

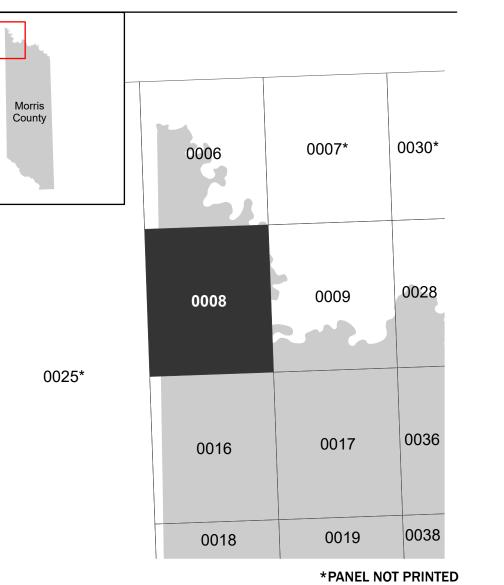
33° 20'37.52" N, 94° 46'52.53" W



94°48'0"W



# PANEL LOCATOR



# NATIONAL FLOOD INSURANCE PROGRAM FLOOD INSURANCE RATE MAP MORRIS COUNTY, TEXAS

AND INCORPORATED AREAS



## **Panel Contains:**

National Flood Insurance Program

**FEMA** 

COMMUNITY MORRIS COUNTY UNINCORPORATED AREAS

NUMBER PANEL SUFFIX 480943 0008 C

### MAP NUMBER 48343C0008C EFFECTIVE DATE Prelim Issue Date: 09/18/2024