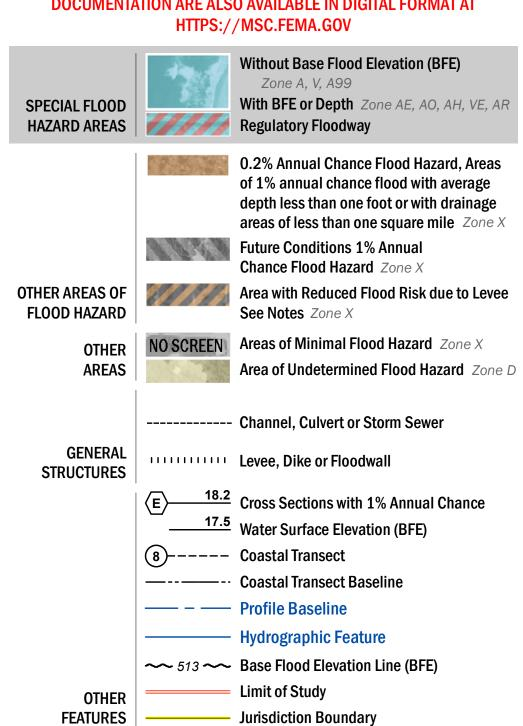


SEE FIS REPORT FOR DETAILED LEGEND AND INDEX MAP FOR FIRM PANEL LAYOUT THE INFORMATION DEPICTED ON THIS MAP AND SUPPORTING **DOCUMENTATION ARE ALSO AVAILABLE IN DIGITAL FORMAT AT**




For information and questions about this Flood Insurance Rate Map (FIRM), available products associated with this FIRM, including historic versions, the current map date for each FIRM panel, how to order products, or the National Flood Insurance Program (NFIP) in general, please call the FEMA Mapping and Insurance eXchange at 1-877-FEMA-MAP (1-877-336-2627) or visit the FEMA Flood Map Service Center website at https://msc.fema.gov. Available products may include previously issued Letters of Map Change, a Flood Insurance Study Report, and/or digital versions of this map. Many of these products can be ordered or obtained directly from the website.

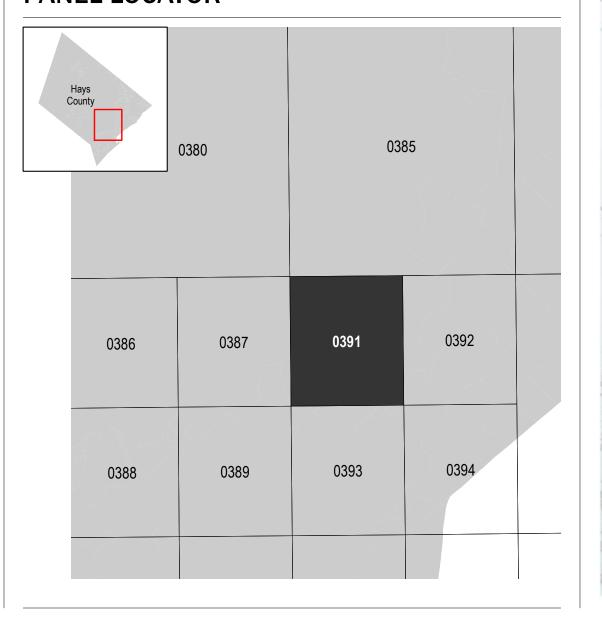
Communities annexing land on adjacent FIRM panels must obtain a current copy of the adjacent panel as well as the current FIRM Index. These may be ordered directly from the Map Service Center at the number listed

For community and countywide map dates refer to the Flood Insurance Study report for this jurisdiction. To determine if flood insurance is available in this community, contact your Insurance agent or call the National Flood Insurance Program at 1-800-638-6620.

Base map information shown on the FIRM was provided by TxDOT, the City of San Marcos, USGS and the Texas Natural Resources Information System. This imagery was flown in 2015 and was produced with a 0.5-meter ground sample distance.



PANEL LOCATOR



NATIONAL FLOOD INSURANCE PROGRAM FLOOD INSURANCE RATE MAP

HAYS COUNTY, TEXAS and Incorporated Areas PANEL 391 OF 525



Panel Contains: COMMUNITY HAYS COUNTY SAN MARCOS, CITY OF

National Flood Insurance Program

FEMA

SZONEX

NUMBER PANEL SUFFIX 480321 0391 485505

REVISED PRELIMINARY

12/14/2022

VERSION NUMBER 2.3.3.3 **MAP NUMBER** 48209C0391G MAP REVISED