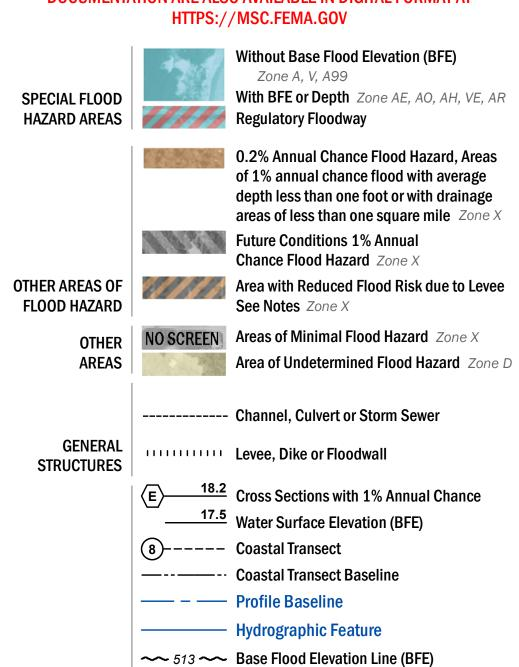


SEE FIS REPORT FOR DETAILED LEGEND AND INDEX MAP FOR FIRM PANEL LAYOUT
THE INFORMATION DEPICTED ON THIS MAP AND SUPPORTING
DOCUMENTATION ARE ALSO AVAILABLE IN DIGITAL FORMAT AT



Limit of Study

Jurisdiction Boundary

OTHER

FEATURES

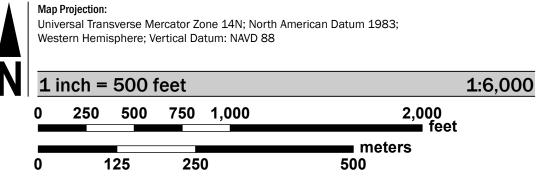
For information and questions about this Flood Insurance Rate Map (FIRM), available products associated with this FIRM, including historic versions, the current map date for each FIRM panel, how to order products, or the National Flood Insurance Program (NFIP) in general, please call the FEMA Mapping and Insurance eXchange at 1-877-FEMA-MAP (1-877-336-2627) or visit the FEMA Flood Map Service Center website at https://msc.fema.gov. Available products may include previously issued Letters of Map Change, a Flood Insurance Study Report, and/or digital versions of this map. Many of these products can be ordered or obtained directly from the website.

Communities annexing land on adjacent FIRM panels must obtain a current copy of the adjacent panel as well as the current FIRM Index. These may be ordered directly from the Map Service Center at the number listed

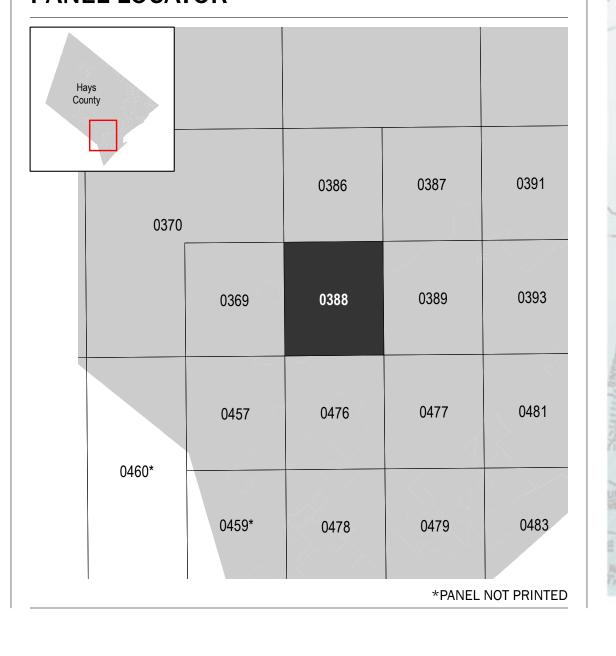
For community and countywide map dates refer to the Flood Insurance Study report for this jurisdiction.

To determine if flood insurance is available in this community, contact your Insurance agent or call the National Flood Insurance Program at 1-800-638-6620.

Base map information shown on the FIRM was provided by TxDOT, the City of San Marcos, USGS and the Texas Natural Resources Information System. This imagery was flown in 2015 and was produced with a 0.5-meter ground sample distance.



PANEL LOCATOR



NATIONAL FLOOD INSURANCE PROGRAM

HAYS COUNTY, TEXAS
and Incorporated Areas

and Incorporated Areas

PANEL 388 OF 525

FEN Contains:

Panel Contains:
COMMUNITY
HAYS COUNTY
SAN MARCOS, CITY OF

National Flood Insurance Program

SZONEX

FEMA

 NUMBER
 PANEL
 SUFFIX

 480321
 0388
 G

 485505
 0388
 G

REVISED PRELIMINARY 12/14/2022

VERSION NUMBER
2.3.3.3

MAP NUMBER
48209C0388G

MAP REVISED