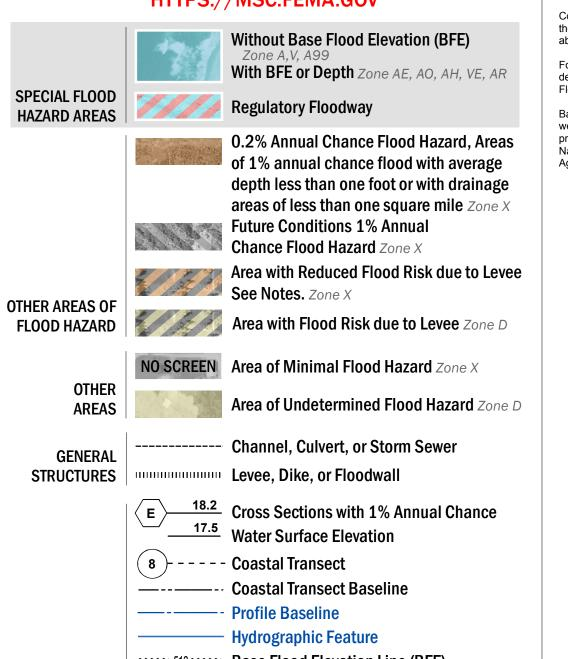


FLOOD HAZARD INFORMATION

SEE FIS REPORT FOR DETAILED LEGEND AND INDEX MAP FOR FIRM PANEL LAYOUT THE INFORMATION DEPICTED ON THIS MAP AND SUPPORTING DOCUMENTATION ARE ALSO AVAILABLE IN DIGITAL FORMAT AT HTTPS://MSC.FEMA.GOV



Base Flood Elevation Line (BFE) Limit of Study OTHER

FEATURES	Jurisdiction Boundary
----------	-----------------------

NOTES TO USERS


For information and questions about this Flood Insurance Rate Map (FIRM), available products associated with this FIRM, including historic versions, the current map date for each FIRM panel, how to order products, or the National Flood Insurance Program (NFIP) in general, please call the FEMA Mapping and Insurance Exchange at 1-877-FEMA-MAP (1-877-336-2627) or visit the FEMA Flood Map Service Center website at https://msc.fema.gov. Available products may include previously issued Letters of Map Change, a Flood Insurance Study Report, and/or digital versions of this map. Many of these products can be ordered or obtained directly from the website.

Communities annexing land on adjacent FIRM panels must obtain a current copy of the adjacent panel as well as the current FIRM Index. These may be ordered directly from the Flood Map Service Center at the number listed above.

For community and countywide map dates refer to the Flood Insurance Study Report for this jurisdiction. To determine if flood insurance is available in this community, contact your Insurance agent or call the National Flood Insurance Program at 1-800-638-6620.

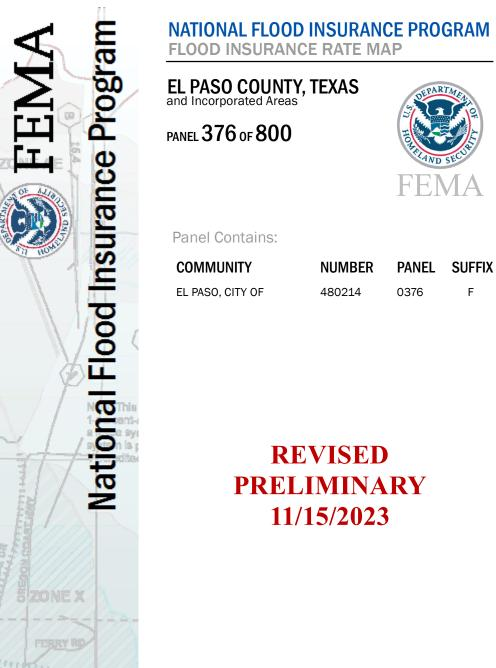
Base map information shown on this FIRM was derived from multiple sources.Road centerlines and railroad tracks were provided by PdN Mapa. El Paso City Limits were provided by the City of El Paso. Vinton City limits were provided by the Village of Vinton. Watershed boundaries were provided by the US Department of Agriculture-Natural Resources Conservation Service (USDA/NRCS). Aerial Imgaery was provided by the US department of Agriculture - Farm Service Agency, dated 2018.

SCALE



PANEL LOCATOR





VERSION NUMBER 2.3.3.4 MAP NUMBER 48141C0376F **EFFECTIVE DATE**

fema

F

0376