

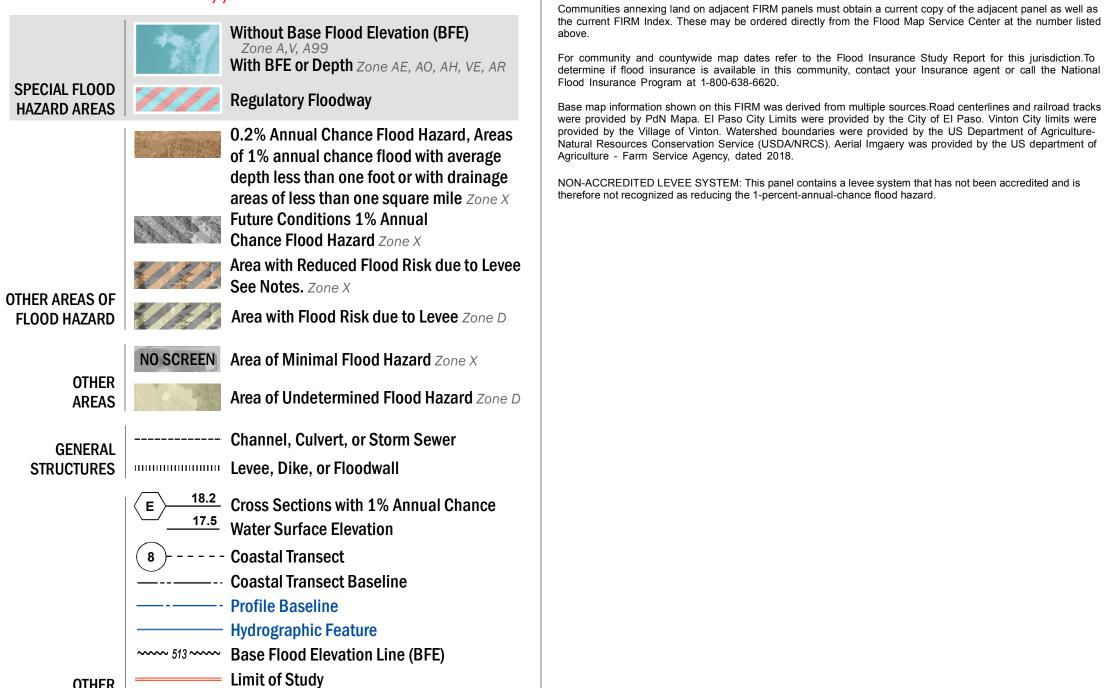
⁰³51^{0′}

FLOOD HAZARD INFORMATION

OTHER

FEATURES

SEE FIS REPORT FOR DETAILED LEGEND AND INDEX MAP FOR FIRM PANEL LAYOUT THE INFORMATION DEPICTED ON THIS MAP AND SUPPORTING DOCUMENTATION ARE ALSO AVAILABLE IN DIGITAL FORMAT AT HTTPS://MSC.FEMA.GOV



Jurisdiction Boundary

NOTES TO USERS

For information and questions about this Flood Insurance Rate Map (FIRM), available products associated with this

FIRM, including historic versions, the current map date for each FIRM panel, how to order products, or the


National Flood Insurance Program (NFIP) in general, please call the FEMA Mapping and Insurance Exchange at

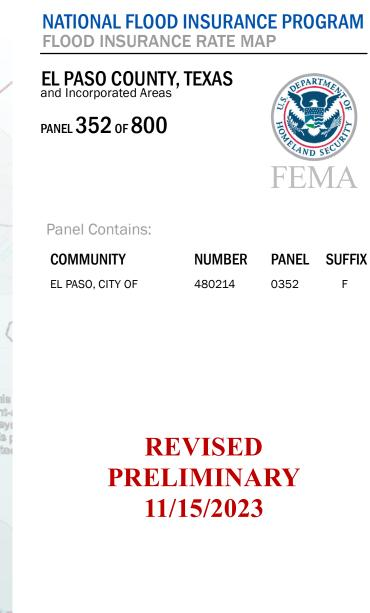
1-877-FEMA-MAP (1-877-336-2627) or visit the FEMA Flood Map Service Center website at https://msc.fema.gov.

Available products may include previously issued Letters of Map Change, a Flood Insurance Study Report,

and/or digital versions of this map. Many of these products can be ordered or obtained directly from the website.

SCALE





VERSION NUMBER 2.3.3.4 MAP NUMBER 48141C0352F **EFFECTIVE DATE**

F