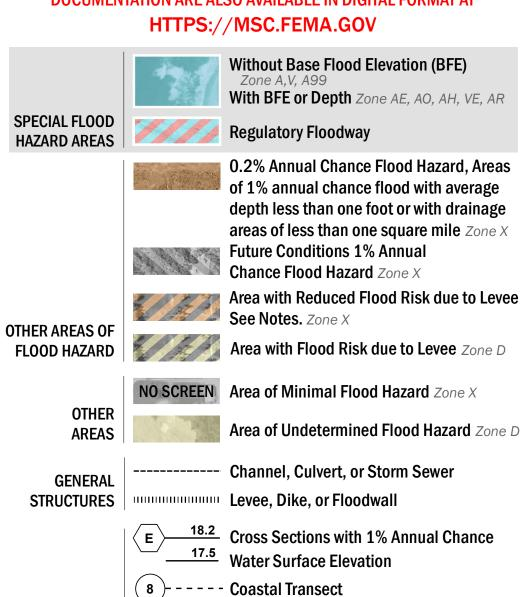


### **FLOOD HAZARD INFORMATION**

SEE FIS REPORT FOR DETAILED LEGEND AND INDEX MAP FOR FIRM PANEL LAYOUT THE INFORMATION DEPICTED ON THIS MAP AND SUPPORTING **DOCUMENTATION ARE ALSO AVAILABLE IN DIGITAL FORMAT AT** 



— -- Coastal Transect Baseline

-- Profile Baseline

- Hydrographic Feature

**Jurisdiction Boundary** 

---- 513 ---- Base Flood Elevation Line (BFE)

Limit of Study

OTHER

**FEATURES** 

#### **NOTES TO USERS**

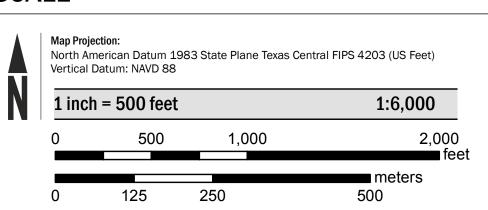
For information and questions about this Flood Insurance Rate Map (FIRM), available products associated with this FIRM, including historic versions,the current map date for each FIRM panel, how to order products, or the National Flood Insurance Program (NFIP) in general, please call the FEMA Map Information eXchange at 1-877-FEMA-MAP (1-877-336-2627) or visit the FEMA Flood Map Service Center website at https://msc.fema.gov. Available products may include previously issued Letters of Map Change, a Flood Insurance Study Report, and/or digital versions of this map.Many of these products can be ordered or obtained directly from the website. Communities annexing land on adjacent FIRM panels must obtain a current copy of the adjacent panel as well as the current FIRM Index. These may be ordered directly from the Flood Map Service Center at the number listed

For community and countywide map dates refer to the Flood Insurance Study Report for this jurisdiction.To

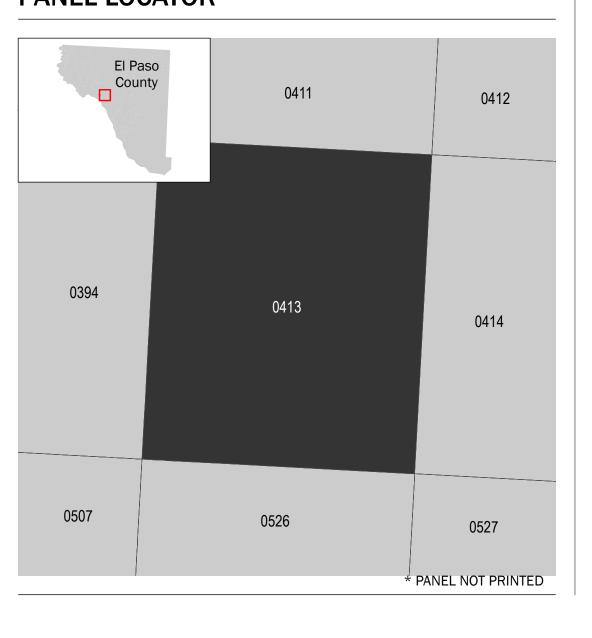
determine if flood insurance is available in this community, contact your Insurance agent or call the National Flood Insurance Program at 1-800-638-6620.

Base map information shown on this FIRM was derived from multiple sources. Road centerlines and railroad tracks were provided by PdN Mapa. El Paso City Limits were provided by the City of El Paso. Vinton City limits were provided by the Village of Vinton. Watershed boundaries were provided by the US Department of Agriculture-Natural Resources Conservation Service (USDA/NRCS). Aerial Imgaery was provided by the US department of Agriculture - Farm Service Agency, dated 2018.

### **SCALE**



## **PANEL LOCATOR**

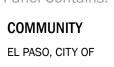


# National Flood Insurance Program NATIONAL FLOOD INSURANCE PROGRAM FLOOD INSURANCE RATE MAP EL PASO COUNTY, TEXAS and Incorporated Areas

PANEL **413** of **800** 



Panel Contains:



FEMA

SZONEX

NUMBER PANEL SUFFIX 480214 0413

**PRELIMINARY JULY 8, 2020** 

> **VERSION NUMBER** 2.3.3.4 **MAP NUMBER** 48141C0413F

> > **EFFECTIVE DATE**