

97°40'0"W

FLOOD HAZARD INFORMATION

NOTES TO USERS

97°40'0"W

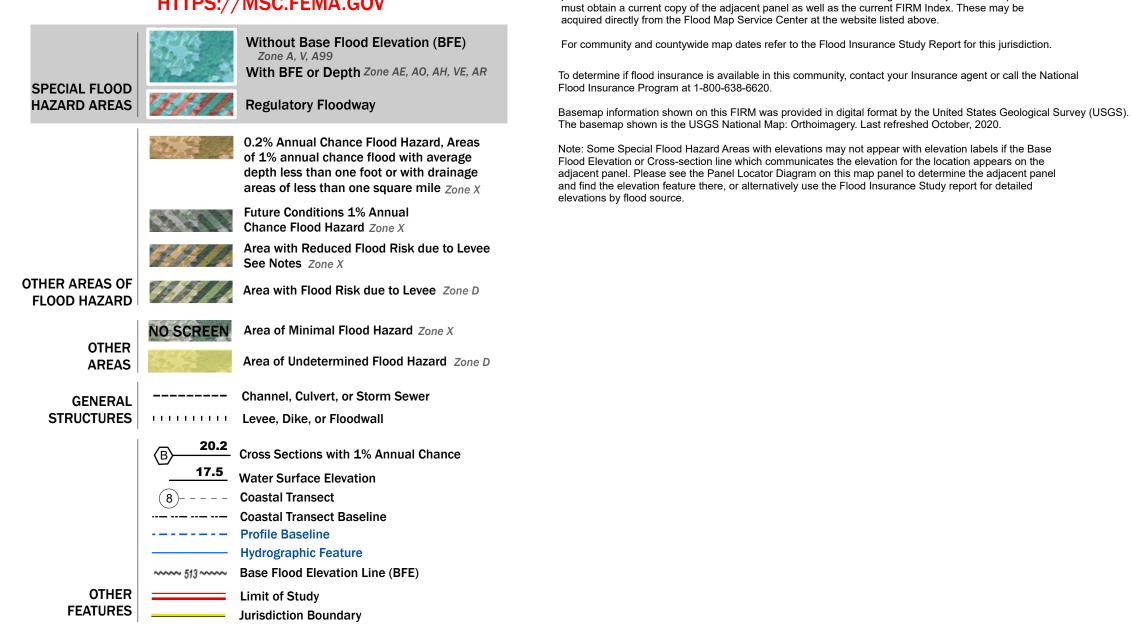
For information and questions about this Flood Insurance Rate Map (FIRM), available effective flood hazard

Service Center website at https://msc.fema.gov. Available products may include previously issued Letters of Map Change, a Flood Insurance Study Report, and/or digital versions of this map. Many of these

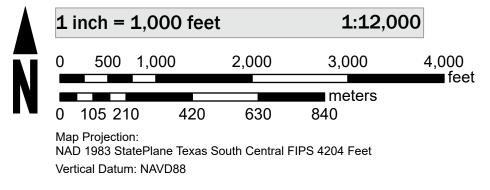
products can be downloaded from the website. Communities annexing land on adjacent FIRM panels

information for your community, or the National Flood Insurance Program (NFIP) in general, please call the FEMA Mapping and Insurance eXchange at 1-877-FEMA-MAP (1-877-336-2627) or visit the FEMA Flood Map

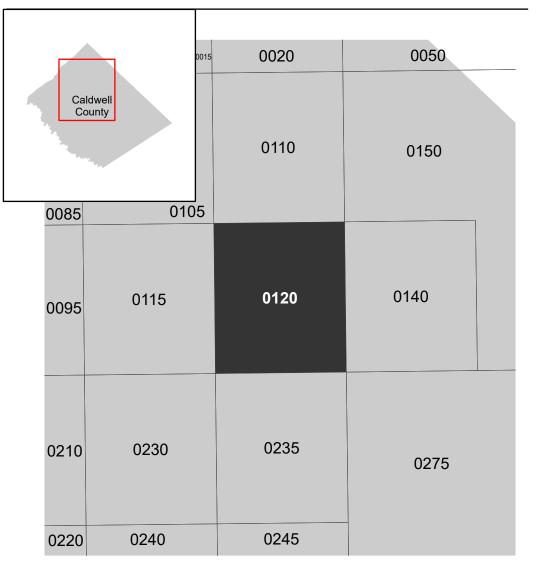
SEE FIS REPORT FOR DETAILED LEGEND AND INDEX MAP FOR FIRM PANEL LAYOUT THE INFORMATION DEPICTED ON THIS MAP AND SUPPORTING DOCUMENTATION ARE ALSO AVAILABLE IN DIGITAL FORMAT AT HTTPS://MSC.FEMA.GOV



SCALE



PANEL LOCATOR



97°38'0"W NATIONAL FLOOD INSURANCE PROGRAM National Flood Insurance Program S FEMA FLOOD INSURANCE RATE MAP CALDWELL COUNTY TEXAS AND INCORPORATED AREAS **Panel Contains:** COMMUNITY NUMBER PANEL SUFFIX CITY OF LOCKHART CALDWELL COUNTY 480095 480094 UNINCORPORATED AREAS **EFFECTIVE DATE**

97°38'0"W

0120

0120

MAP NUMBER 48055C0120F

Prelim Issue Date: 08/16/2024