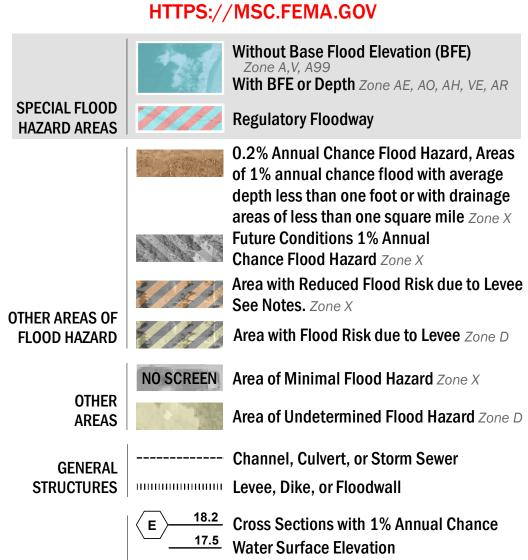


## FLOOD HAZARD INFORMATION

SEE FIS REPORT FOR DETAILED LEGEND AND INDEX MAP FOR FIRM PANEL LAYOUT THE INFORMATION DEPICTED ON THIS MAP AND SUPPORTING DOCUMENTATION ARE ALSO AVAILABLE IN DIGITAL FORMAT AT



8 ---- Coastal Transect

-------- Profile Baseline

OTHER

**FEATURES** 

—--- Coastal Transect Baseline

Hydrographic Feature

Jurisdiction Boundary

**Base Flood Elevation Line (BFE)** 

Limit of Study

## **NOTES TO USERS**

For information and questions about this Flood Insurance Rate Map (FIRM), available products associated with this FIRM, including historic versions, the current map date for each FIRM panel, how to order products, or the National Flood Insurance Program (NFIP) in general, please call the FEMA Mapping and Insurance eXchange at 1-877-FEMA-MAP (1-877-336-2627) or visit the FEMA Flood Map Service Center website at https://msc.fema.gov. Available products may include previously issued Letters of Map Change, a Flood Insurance Study Report, and/or digital versions of this map. Many of these products can be ordered or obtained

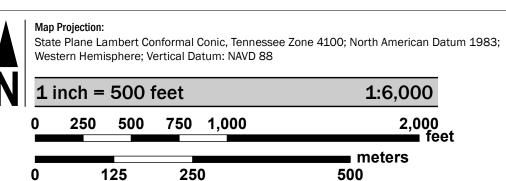
Communities annexing land on adjacent FIRM panels must obtain a current copy of the adjacent panel as well as the current FIRM Index. These may be ordered directly from the Flood Map Service Center at the number listed

For community and countywide map dates refer to the Flood Insurance Study Report for this jurisdiction.

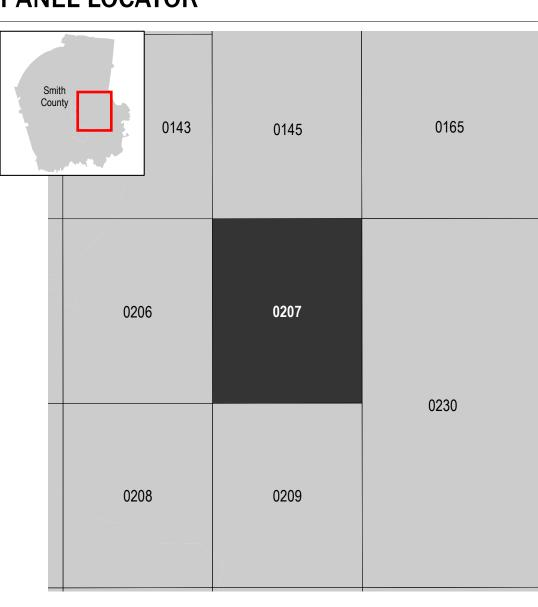
To determine if flood insurance is available in this community, contact your Insurance agent or call the National Flood Insurance Program at 1-800-638-6620.

Base map information shown on this FIRM was provided by the State of Tennessee, Department of Finance & Administration, Strategic Technologies Solutions, GIS Services at https://tnmap.tn.gov/. Data was also obtained from the United States Geological Survey. Ortho imagery was originally produced by the Tennessee Department of Transportation, Office of Aerial Surveys in 2017 and has a 10 inch ground sample distance.

## **SCALE**



## **PANEL LOCATOR**



NATIONAL FLOOD INSURANCE PROGRAM

FLOOD INSURANCE RATE MAP SMITH COUNTY, TENNESSEE and Incorporated Areas

PANEL 207 OF 305

**Panel Contains:** COMMUNITY

National Flood Insurance Program

EEMA

NUMBER PANEL SUFFIX SMITH COUNTY 470283 0207



**VERSION NUMBER** 2.6.3.0 **MAP NUMBER** 47159C0207E **MAP REVISED** 

