

USGS, USDA

FLOOD HAZARD INFORMATION

NOTES TO USERS

For information and questions about this Flood Insurance Rate Map (FIRM), available effective flood hazard

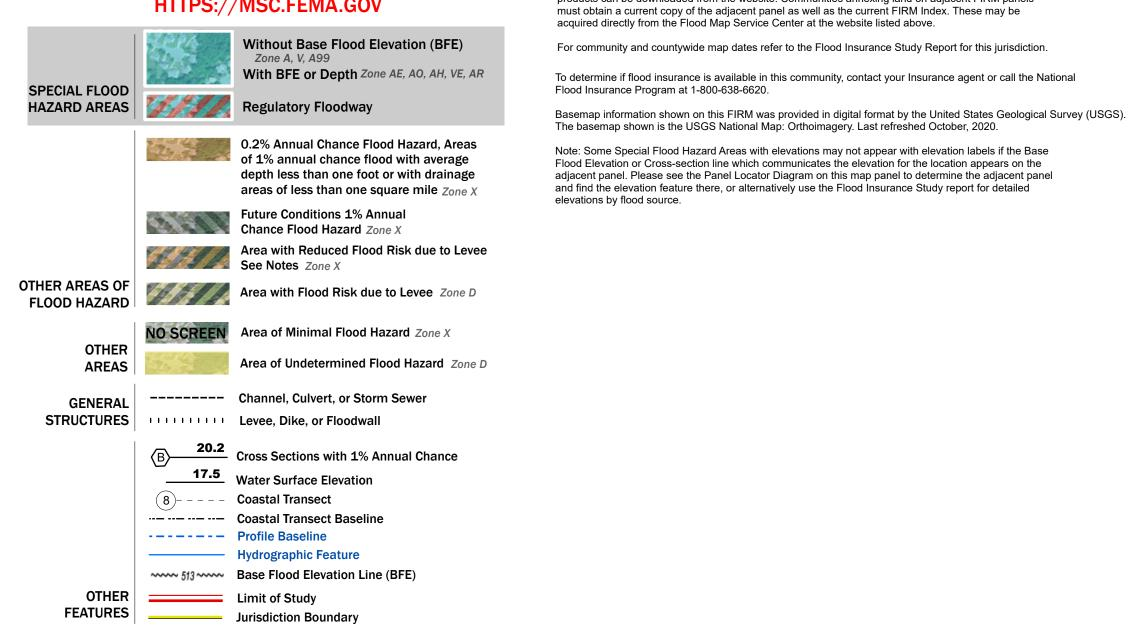
Mapping and Insurance eXchange at 1-877-FEMA-MAP (1-877-336-2627) or visit the FEMA Flood Map Service Center website at https://msc.fema.gov. Available products may include previously issued Letters of Map Change, a Flood Insurance Study Report, and/or digital versions of this map. Many of these products can be downloaded from the website. Communities annexing land on adjacent FIRM panels

information for your community, or the National Flood Insurance Program (NFIP) in general, please call the FEMA


83°26'0"W

SEE FIS REPORT FOR DETAILED LEGEND AND INDEX MAP FOR FIRM PANEL LAYOUT THE INFORMATION DEPICTED ON THIS MAP AND SUPPORTING DOCUMENTATION ARE ALSO AVAILABLE IN DIGITAL FORMAT AT HTTPS://MSC.FEMA.GOV

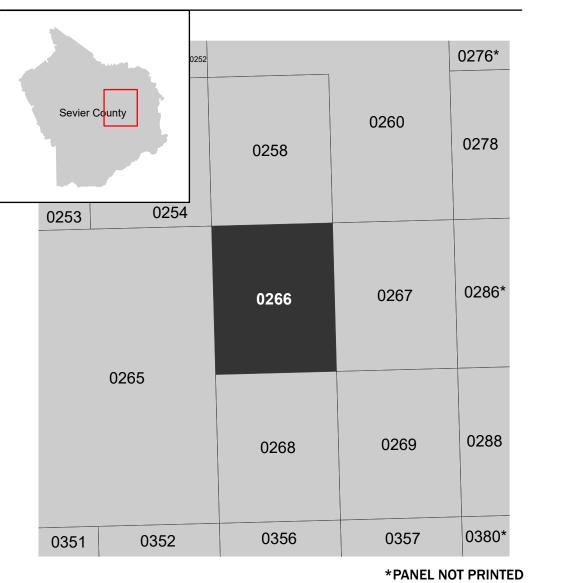
83°26'0"W

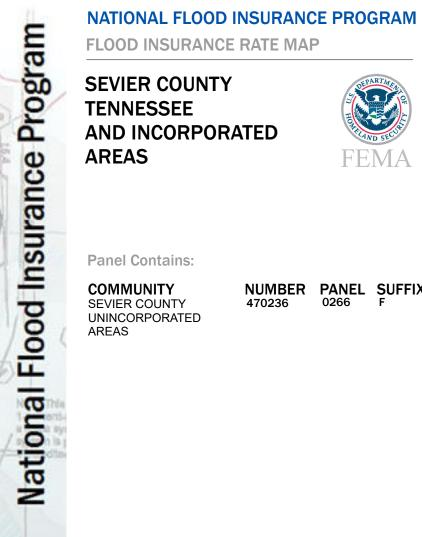


SCALE



PANEL LOCATOR





FEMA

NUMBER PANEL SUFFIX 470236 0266

MAP NUMBER 47155C0266F EFFECTIVE DATE Prelim Issue Date: 08/22/2024