

35° 52'30.02" N, 83° 30'0.01" W

83°30'0"W

35° 50'37.52" N 83° 30'0.01" W 35° 50'37.52" N, 83° 28'7.51" W

NATIONAL FLOOD INSURANCE PROGRAM

83°28'0"W

USGS, USDA

83°28'0"W

83°30'0"W **FLOOD HAZARD INFORMATION**

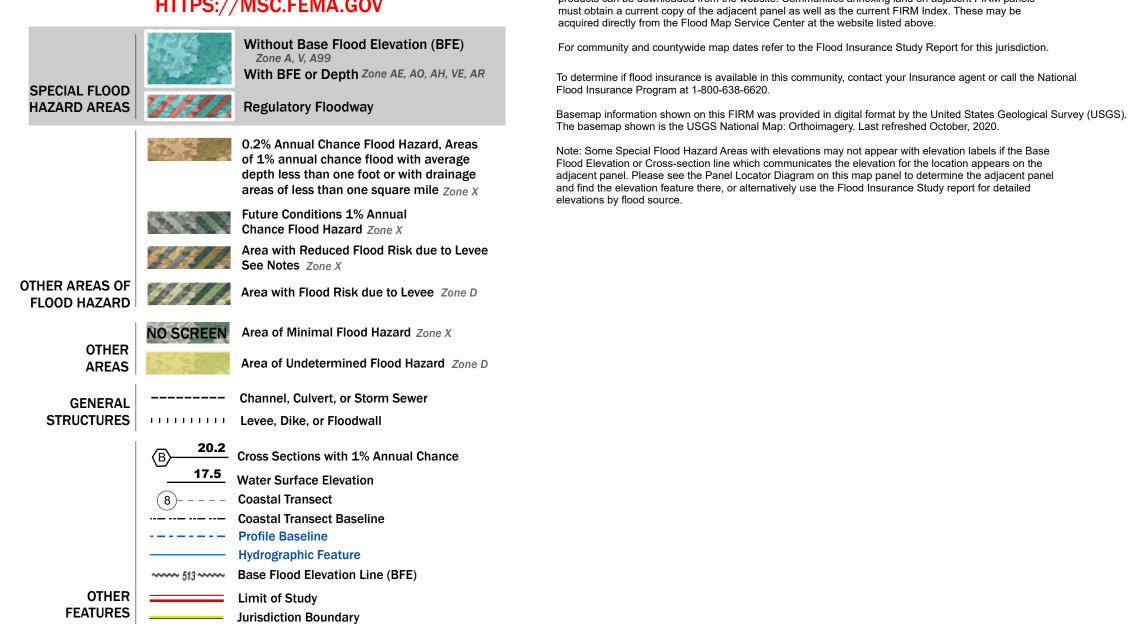
NOTES TO USERS

For information and questions about this Flood Insurance Rate Map (FIRM), available effective flood hazard


Mapping and Insurance eXchange at 1-877-FEMA-MAP (1-877-336-2627) or visit the FEMA Flood Map Service Center website at https://msc.fema.gov. Available products may include previously issued Letters of Map Change, a Flood Insurance Study Report, and/or digital versions of this map. Many of these products can be downloaded from the website. Communities annexing land on adjacent FIRM panels

information for your community, or the National Flood Insurance Program (NFIP) in general, please call the FEMA

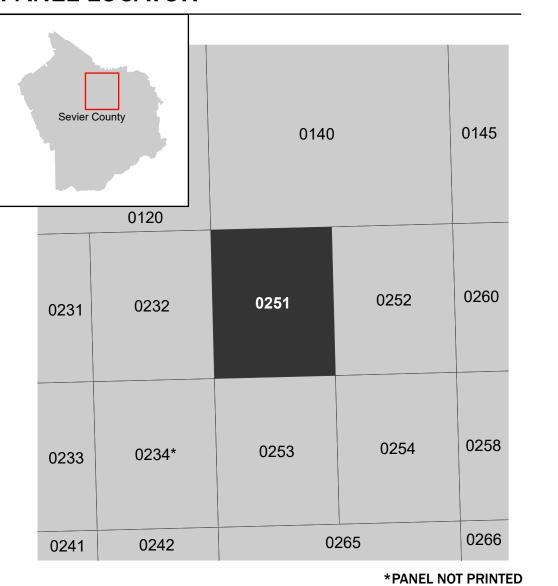
SEE FIS REPORT FOR DETAILED LEGEND AND INDEX MAP FOR FIRM PANEL LAYOUT THE INFORMATION DEPICTED ON THIS MAP AND SUPPORTING DOCUMENTATION ARE ALSO AVAILABLE IN DIGITAL FORMAT AT HTTPS://MSC.FEMA.GOV



SCALE



PANEL LOCATOR



National Flood Insurance Program FLOOD INSURANCE RATE MAP SEVIER COUNTY TENNESSEE AND INCORPORATED AREAS

FEMA



Panel Contains:

COMMUNITY CITY OF SEVIERVILLE SEVIER COUNTY UNINCORPORATED AREAS

NUMBER PANEL SUFFIX 475444 0251 F 470236 0251 F

MAP NUMBER 47155C0251F **EFFECTIVE DATE** Prelim Issue Date: 08/22/2024