

85°0'0"W

84°58'0"V

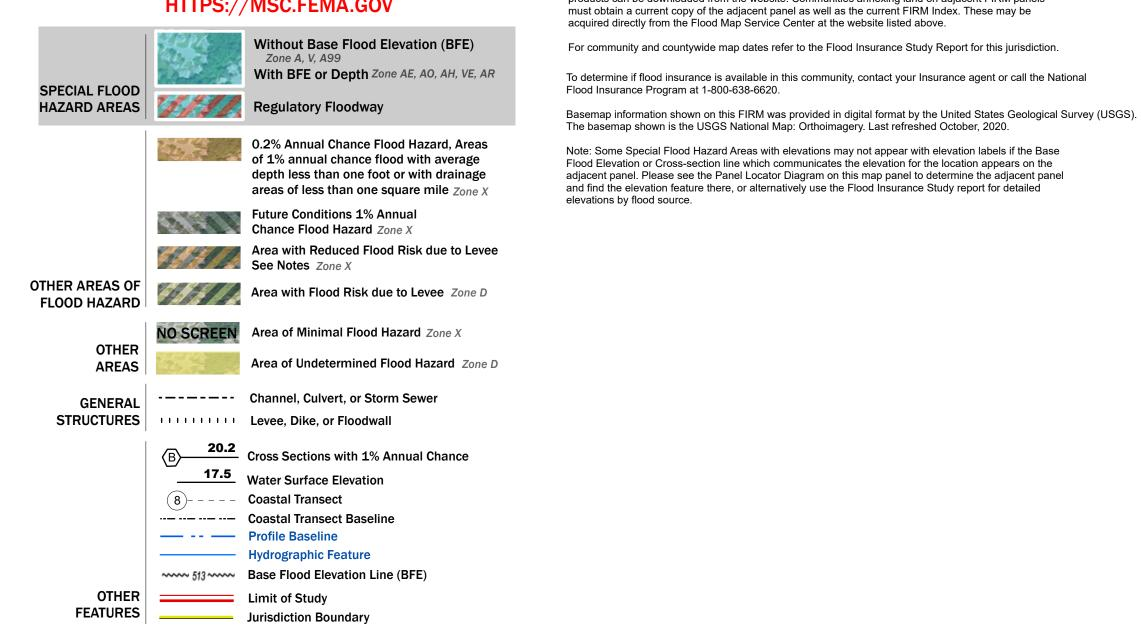
## 85°0'0"W **FLOOD HAZARD INFORMATION**

## **NOTES TO USERS**


For information and questions about this Flood Insurance Rate Map (FIRM), available effective flood hazard

information for your community, or the National Flood Insurance Program (NFIP) in general, please call the FEMA Mapping and Insurance Information eXchange at 1-877-FEMA-MAP (1-877-336-2627) or visit the FEMA Flood Map Service Center website at https://msc.fema.gov. Available products may include previously issued Letters of Map Change, a Flood Insurance Study Report, and/or digital versions of this map. Many of these products can be downloaded from the website. Communities annexing land on adjacent FIRM panels

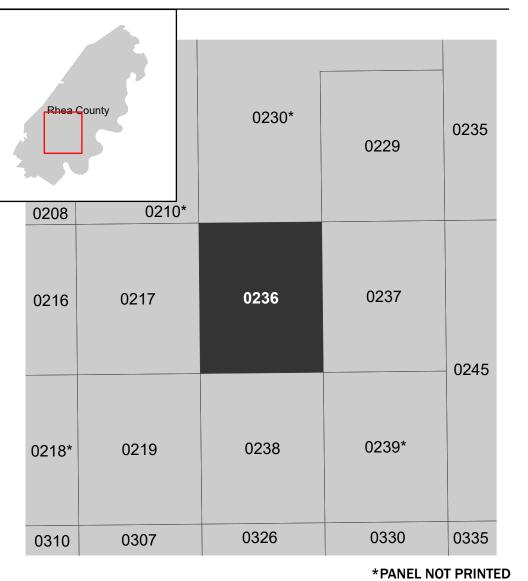
SEE FIS REPORT FOR DETAILED LEGEND AND INDEX MAP FOR FIRM PANEL LAYOUT THE INFORMATION DEPICTED ON THIS MAP AND SUPPORTING DOCUMENTATION ARE ALSO AVAILABLE IN DIGITAL FORMAT AT HTTPS://MSC.FEMA.GOV



## SCALE



## PANEL LOCATOR



NATIONAL FLOOD INSURANCE PROGRAM National Flood Insurance Program **FEMA** FLOOD INSURANCE RATE MAP RHEA COUNTY TENNESSEE AND INCORPORATED AREAS **Panel Contains:** COMMUNITY CITY OF DAYTON RHEA COUNTY UNINCORPORATED - mart

E

0236

0236

84°58'0"W

NUMBER PANEL SUFFIX 470152 470151

MAP NUMBER 47143C0236E **EFFECTIVE DATE** Prelim Issue Date: 06/28/2023