

FLOOD HAZARD INFORMATION

NOTES TO USERS

For information and questions about this Flood Insurance Rate Map (FIRM), available effective flood hazard

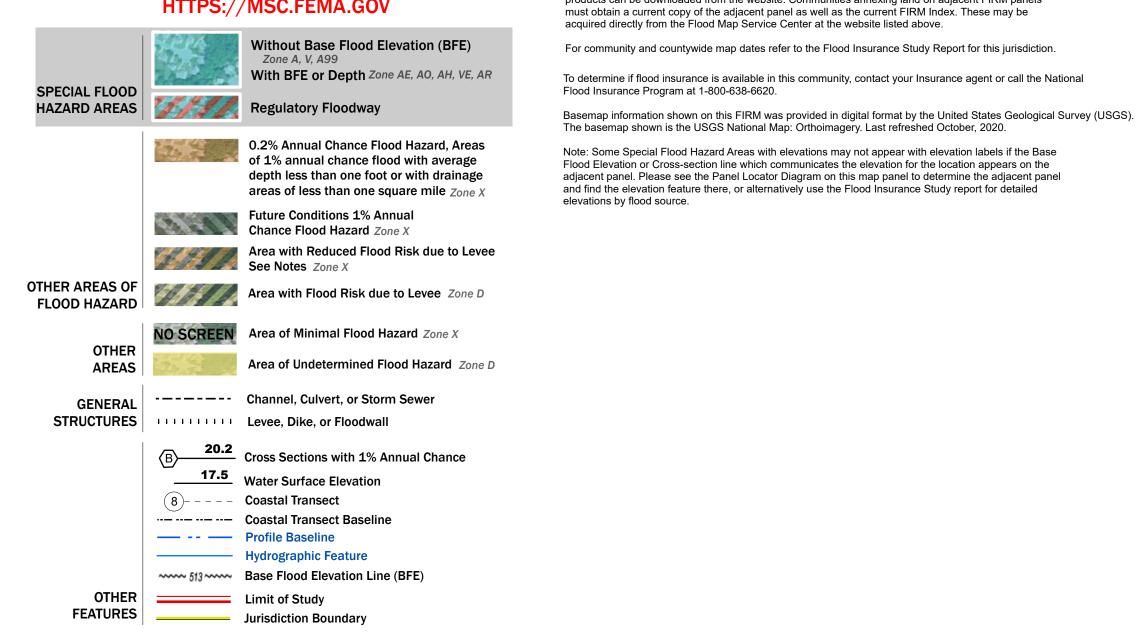
Service Center website at https://msc.fema.gov. Available products may include previously issued Letters of Map Change, a Flood Insurance Study Report, and/or digital versions of this map. Many of these products can be downloaded from the website. Communities annexing land on adjacent FIRM panels

information for your community, or the National Flood Insurance Program (NFIP) in general, please call the FEMA Mapping and Insurance Information eXchange at 1-877-FEMA-MAP (1-877-336-2627) or visit the FEMA Flood Map


SEE FIS REPORT FOR DETAILED LEGEND AND INDEX MAP FOR FIRM PANEL LAYOUT THE INFORMATION DEPICTED ON THIS MAP AND SUPPORTING DOCUMENTATION ARE ALSO AVAILABLE IN DIGITAL FORMAT AT HTTPS://MSC.FEMA.GOV

84°58'0"W

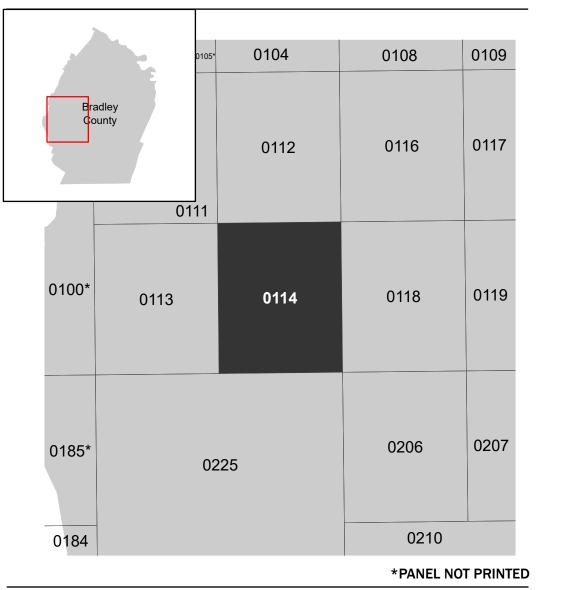
84°58'0"W



SCALE



PANEL LOCATOR



NATIONAL FLOOD INSURANCE PROGRAM FLOOD INSURANCE RATE MAP

BRADLEY COUNTY TENNESSEE AND INCORPORATED AREAS



Panel Contains:

COMMUNITY

BRADLEY COUNTY

UNINCORPORATED

CITY OF CLEVELAND

AREAS

National Flood Insurance Program

FEMA

NUMBER PANEL SUFFIX 470015 0114 F 470357 0114 F

MAP NUMBER 47011C0114F **EFFECTIVE DATE** Prelim Issue Date: 06/28/2023