

84°58'0"W

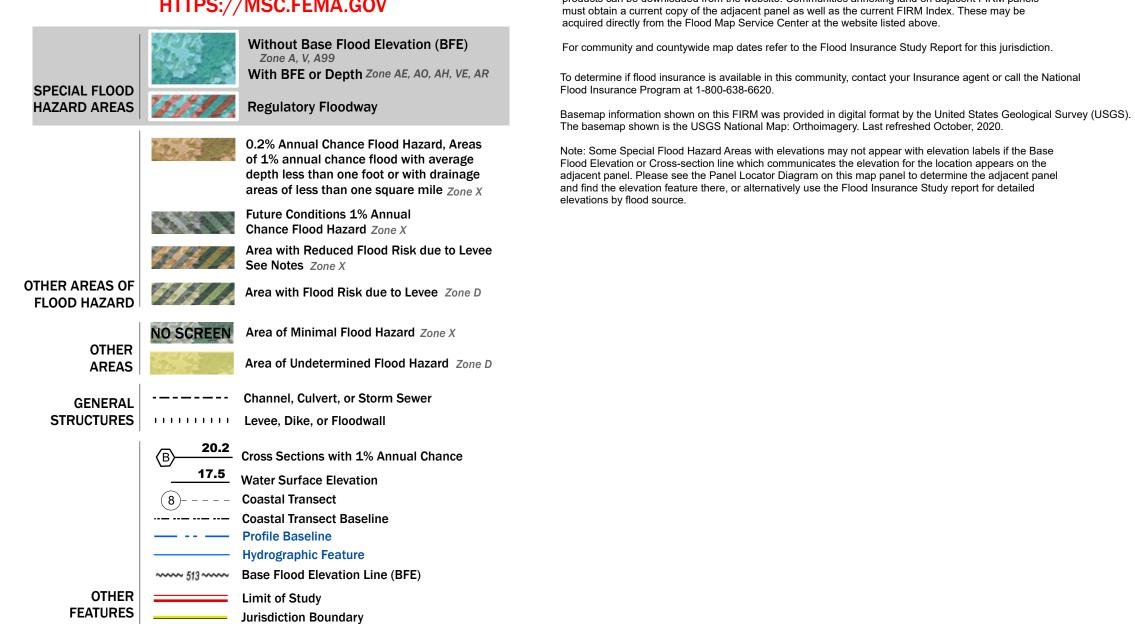
#### 84°58'0"W **FLOOD HAZARD INFORMATION**

# **NOTES TO USERS**

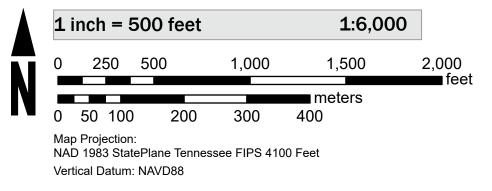
For information and questions about this Flood Insurance Rate Map (FIRM), available effective flood hazard

information for your community, or the National Flood Insurance Program (NFIP) in general, please call the FEMA Mapping and Insurance Information eXchange at 1-877-FEMA-MAP (1-877-336-2627) or visit the FEMA Flood Map Service Center website at https://msc.fema.gov. Available products may include previously issued Letters of Map Change, a Flood Insurance Study Report, and/or digital versions of this map. Many of these products can be downloaded from the website. Communities annexing land on adjacent FIRM panels

SEE FIS REPORT FOR DETAILED LEGEND AND INDEX MAP FOR FIRM PANEL LAYOUT THE INFORMATION DEPICTED ON THIS MAP AND SUPPORTING DOCUMENTATION ARE ALSO AVAILABLE IN DIGITAL FORMAT AT HTTPS://MSC.FEMA.GOV

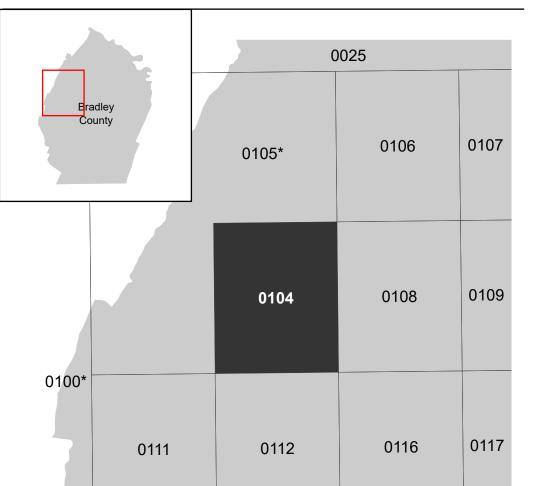


## SCALE



### PANEL LOCATOR

0113

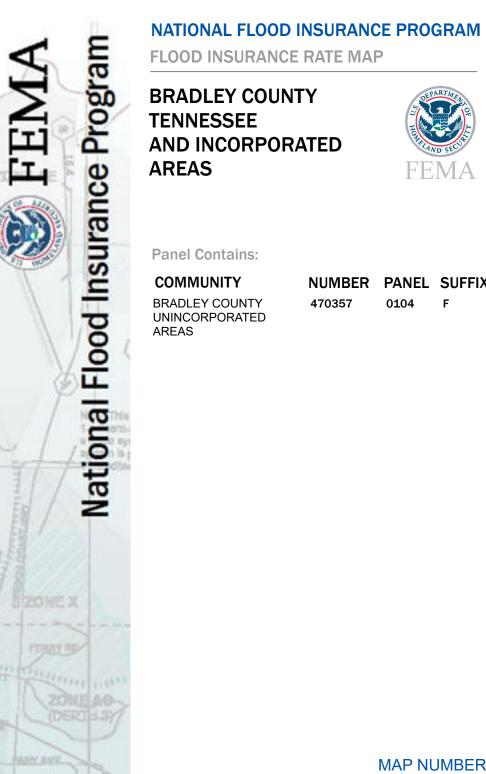


0114

0119

\*PANEL NOT PRINTED

0118



MAP NUMBER 47011C0104F EFFECTIVE DATE Prelim Issue Date: 06/28/2023



#### NUMBER PANEL SUFFIX 470357 0104 F