

35° 28'7.52" N, 85° 13'7.52" W

35° 26'15.02" N, 85° 13'7.52" W

FLOOD HAZARD INFORMATION

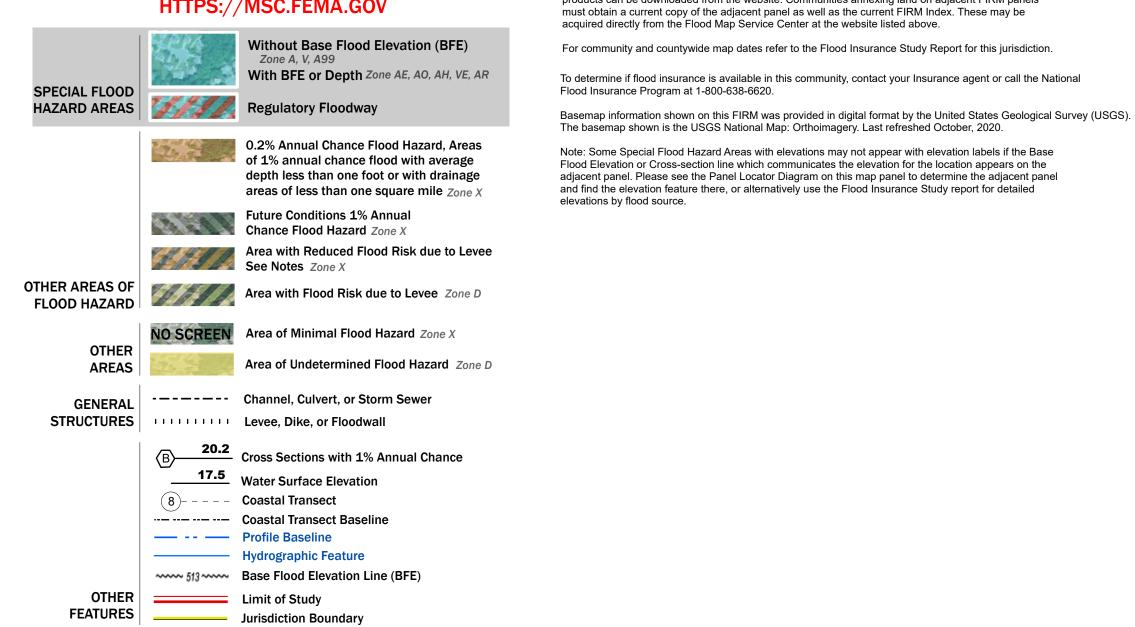
NOTES TO USERS

For information and questions about this Flood Insurance Rate Map (FIRM), available effective flood hazard

Service Center website at https://msc.fema.gov. Available products may include previously issued Letters of Map Change, a Flood Insurance Study Report, and/or digital versions of this map. Many of these products can be downloaded from the website. Communities annexing land on adjacent FIRM panels

information for your community, or the National Flood Insurance Program (NFIP) in general, please call the FEMA Mapping and Insurance Information eXchange at 1-877-FEMA-MAP (1-877-336-2627) or visit the FEMA Flood Map

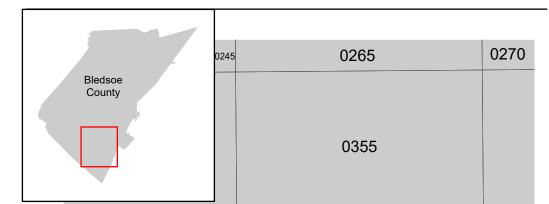
SEE FIS REPORT FOR DETAILED LEGEND AND INDEX MAP FOR FIRM PANEL LAYOUT THE INFORMATION DEPICTED ON THIS MAP AND SUPPORTING DOCUMENTATION ARE ALSO AVAILABLE IN DIGITAL FORMAT AT HTTPS://MSC.FEMA.GOV

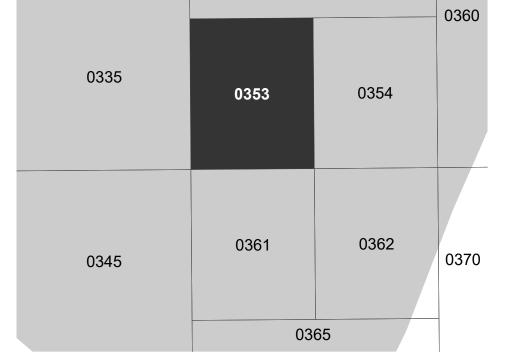


85°14'0"W SCALE

1 inch = 500 feet 1:6,000 0 250 500 1,000 1,500 2,000 N feet meters 0 50 100 200 300 400 Map Projection: NAD 1983 StatePlane Tennessee FIPS 4100 Feet Vertical Datum: NAVD88

PANEL LOCATOR





NATIONAL FLOOD INSURANCE PROGRAM National Flood Insurance Program **FEMA** FLOOD INSURANCE RATE MAP **BLEDSOE COUNTY** TENNESSEE AND INCORPORATED AREAS **Panel Contains:** COMMUNITY BLEDSOE COUNTY UNINCORPORATED AREAS

MAP NUMBER 47007C0353D **EFFECTIVE DATE** Prelim Issue Date: 06/28/2023



NUMBER PANEL SUFFIX 470219 0353 D