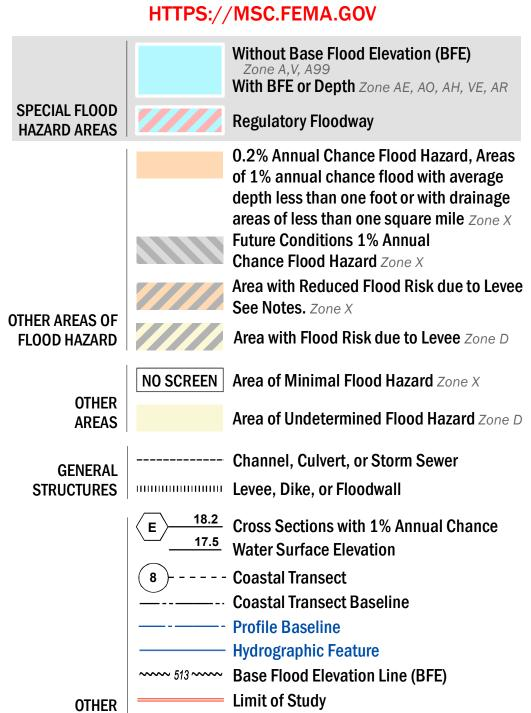


SEE FIS REPORT FOR DETAILED LEGEND AND INDEX MAP FOR FIRM PANEL LAYOUT THE INFORMATION DEPICTED ON THIS MAP AND SUPPORTING DOCUMENTATION ARE ALSO AVAILABLE IN DIGITAL FORMAT AT



Jurisdiction Boundary

FEATURES


For information and questions about this Flood Insurance Rate Map (FIRM), available products associated with this FIRM, including historic versions, the current map date for each FIRM panel, how to order products, or the National Flood Insurance Program (NFIP) in general, please call the FEMA Mapping and Insurance eXchange at 1-877-FEMA-MAP (1-877-336-2627) or visit the FEMA Flood Map Service Center website at https://msc.fema.gov. Available products may include previously issued Letters of Map Change, a Flood Insurance Study Report, and/or digital versions of this map. Many of these products can be ordered or obtained

Communities annexing land on adjacent FIRM panels must obtain a current copy of the adjacent panel as well as the current FIRM Index. These may be ordered directly from the Flood Map Service Center at the number listed

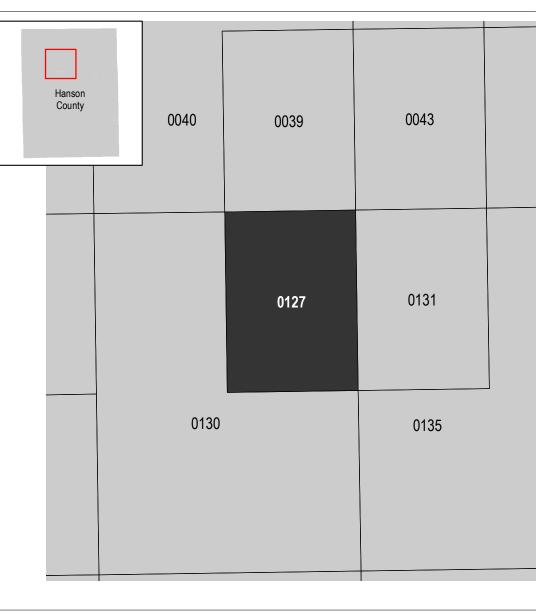
For community and countywide map dates refer to the Flood Insurance Study Report for this jurisdiction.

To determine if flood insurance is available in this community, contact your Insurance agent or call the National Flood Insurance Program at 1-800-638-6620.

Base map information shown on this FIRM was derived from the Federal Emergency Management Agency, 2009; South Dakota Bureau of Information and Telecommunications, 2021; South Dakota Department of Transportation, 2021; U.S. Army Corps of Engineers, 2008; U.S. Geological Survey, 2010, U.S. Geological Survey-Water Resources, 2021, and U.S. Geological Survey-Geospatial, 2021.



PANEL LOCATOR



NATIONAL FLOOD INSURANCE PROGRAM FLOOD INSURANCE RATE MAP

HANSON COUNTY, SOUTH DAKOTA

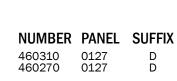




Panel Contains: COMMUNITY FULTON, TOWN OF HANSON COUNTY

National Flood Insurance Program

FEMA



PRELIMINARY 03/25/2022

> **VERSION NUMBER** 2.6.4.6 MAP NUMBER 46061C0127D MAP REVISED