

45° 37'30.02" N, 121° 11'15.05" Ŵ

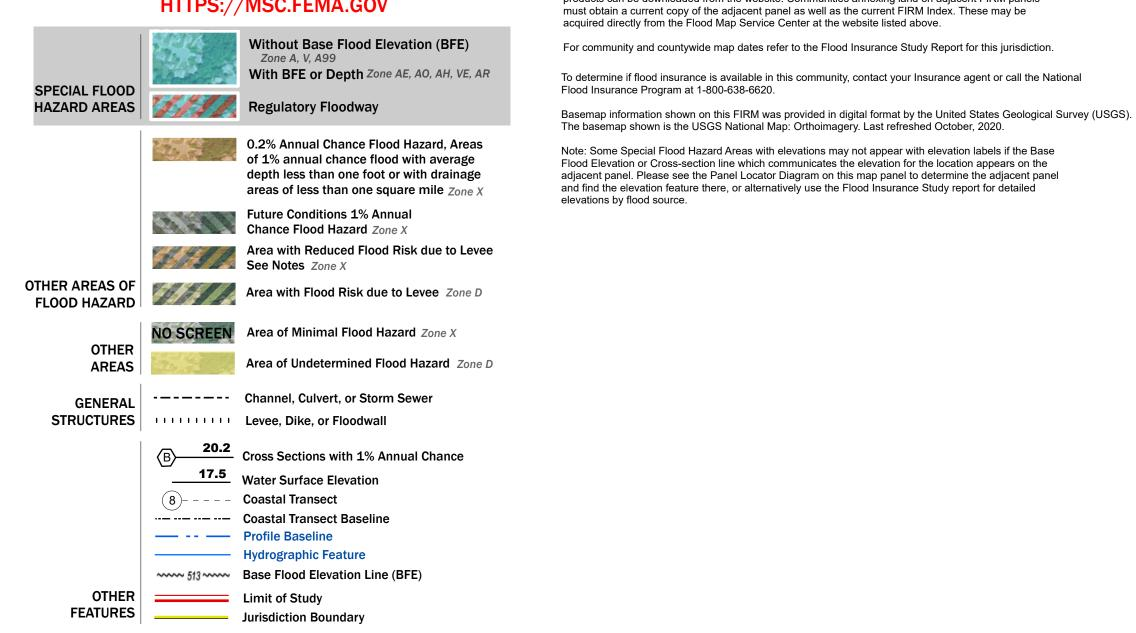
FLOOD HAZARD INFORMATION

NOTES TO USERS

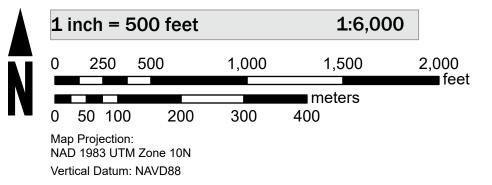
For information and questions about this Flood Insurance Rate Map (FIRM), available effective flood hazard

information for your community, or the National Flood Insurance Program (NFIP) in general, please call the FEMA Mapping and Insurance Information eXchange at 1-877-FEMA-MAP (1-877-336-2627) or visit the FEMA Flood Map Service Center website at https://msc.fema.gov. Available products may include previously issued Letters of Map Change, a Flood Insurance Study Report, and/or digital versions of this map. Many of these products can be downloaded from the website. Communities annexing land on adjacent FIRM panels

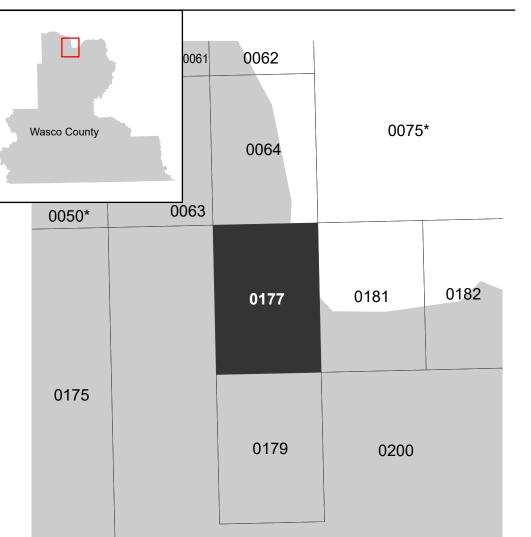
SEE FIS REPORT FOR DETAILED LEGEND AND INDEX MAP FOR FIRM PANEL LAYOUT THE INFORMATION DEPICTED ON THIS MAP AND SUPPORTING DOCUMENTATION ARE ALSO AVAILABLE IN DIGITAL FORMAT AT HTTPS://MSC.FEMA.GOV



121°12'0"W SCALE



PANEL LOCATOR



NATIONAL FLOOD INSURANCE PROGRAM National Flood Insurance Program S FEMA FLOOD INSURANCE RATE MAP WASCO COUNTY, OREGON AND INCORPORATED AREAS **Panel Contains:** COMMUNITY WASCO COUNTY UNINCORPORATED AREAS CITY OF THE DALLES

MAP NUMBER 41065C0177C EFFECTIVE DATE Prelim Issue Date: 10/14/2022

NUMBER PANEL SUFFIX

0177 C

0177 C

410229

410237

*PANEL NOT PRINTED