



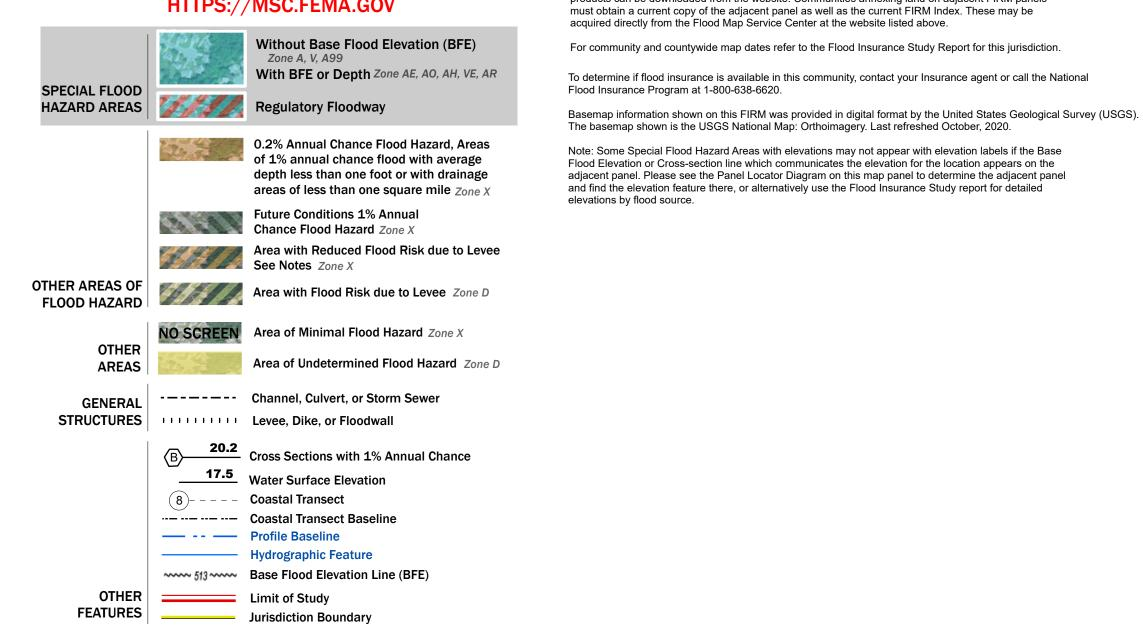
## **FLOOD HAZARD INFORMATION**

## **NOTES TO USERS**

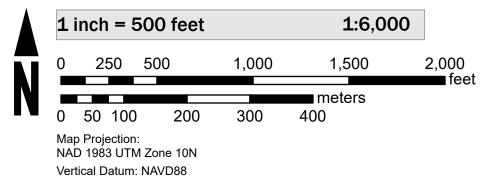
For information and questions about this Flood Insurance Rate Map (FIRM), available effective flood hazard

information for your community, or the National Flood Insurance Program (NFIP) in general, please call the FEMA Mapping and Insurance Information eXchange at 1-877-FEMA-MAP (1-877-336-2627) or visit the FEMA Flood Map Service Center website at https://msc.fema.gov. Available products may include previously issued Letters of Map Change, a Flood Insurance Study Report, and/or digital versions of this map. Many of these products can be downloaded from the website. Communities annexing land on adjacent FIRM panels

SEE FIS REPORT FOR DETAILED LEGEND AND INDEX MAP FOR FIRM PANEL LAYOUT THE INFORMATION DEPICTED ON THIS MAP AND SUPPORTING DOCUMENTATION ARE ALSO AVAILABLE IN DIGITAL FORMAT AT HTTPS://MSC.FEMA.GOV

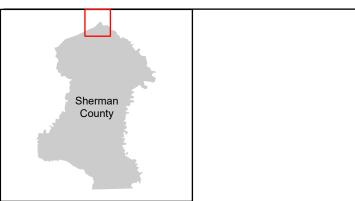


## SCALE



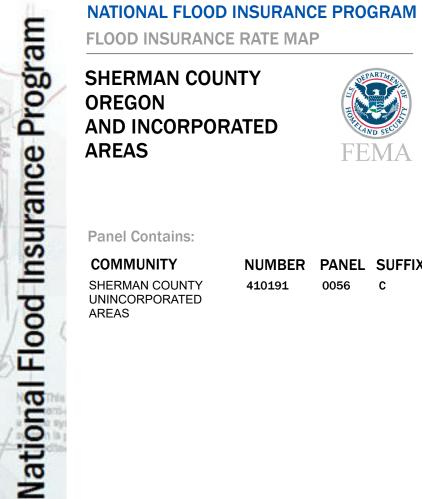
120°40'0"W

## PANEL LOCATOR





\*PANEL NOT PRINTED



SHERMAN COUNTY OREGON AND INCORPORATED AREAS



**Panel Contains:** 

S FEMA

COMMUNITY SHERMAN COUNTY UNINCORPORATED AREAS

NUMBER PANEL SUFFIX 410191 0056 C

MAP NUMBER 41055C0056C EFFECTIVE DATE Prelim Issue Date: 08/12/2022