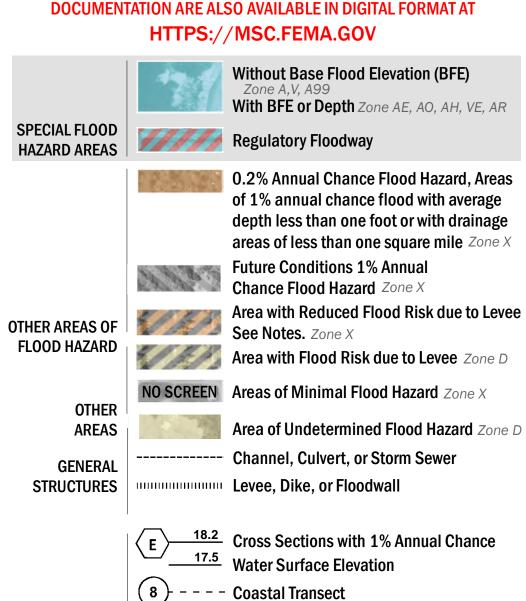


FLOOD HAZARD INFORMATION

SEE FIS REPORT FOR DETAILED LEGEND AND INDEX MAP FOR FIRM PANEL LAYOUT THE INFORMATION DEPICTED ON THIS MAP AND SUPPORTING **DOCUMENTATION ARE ALSO AVAILABLE IN DIGITAL FORMAT AT**



Coastal Transect Baseline

Hydrographic Feature

Jurisdiction Boundary

Base Flood Elevation Line (BFE)

Limit of Study

--------- Profile Baseline

OTHER

FEATURES

NOTES TO USERS

of this revision.

For information and questions about this Flood Insurance Rate Map (FIRM), available products associated with this FIRM, including historic versions, the current map date for each FIRM panel, how to order products, or the National Flood Insurance Program (NFIP) in general, please call the FEMA Mapping Insurance eXchange at 1-877-FEMA-MAP (1-877-336-2627) or visit the FEMA Flood Map Service Center website at https://msc.fema.gov. Available products may include previously issued Letters of Map Change, a Flood Insurance Study Report, and/or digital versions of this map. Many of these products can be ordered or obtained directly from the website.


Communities annexing land on adjacent FIRM panels must obtain a current copy of the adjacent panel as well as the current FIRM Index. These may be ordered directly from the Flood Map Service Center at the number listed

For community and countywide map dates refer to the Flood Insurance Study Report for this jurisdiction. To determine if flood insurance is available in this community, contact your Insurance agent or call the National Flood Insurance Program at 1-800-638-6620.

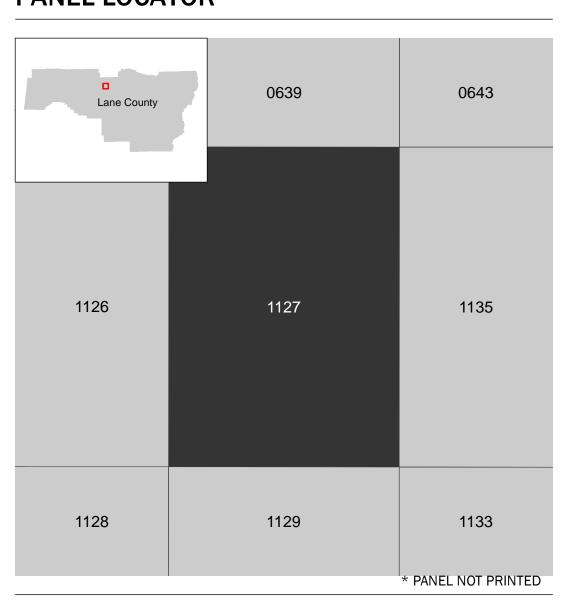
Base map information shown on this FIRM was derived from multiple sources. including digital imagery provided by the National Agriculture Imagery Program, dated 2016

Flood elevations on this map are referenced to the National Geodetic Vertical Datum of 1929 and the North American Vertical Datum of 1988. See Section 5.2, Table 12 of the accompanying Flood Insurance Study report to obtain a list of streams that have not been updated to the North American Vertical Datum of 1988 as part

SCALE



PANEL LOCATOR

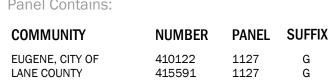


National Flood Insurance Program NATIONAL FLOOD INSURANCE PROGRAM FLOOD INSURANCE RATE MAP LANE COUNTY, OREGON PANEL 1127 of 2975

Panel Contains:

FEMA

SIZONE X



REVISED PRELIMINARY 1/28/2022

> **VERSION NUMBER** 2.5.3.0 **MAP NUMBER** 41039C1127G

> > MAP REVISED