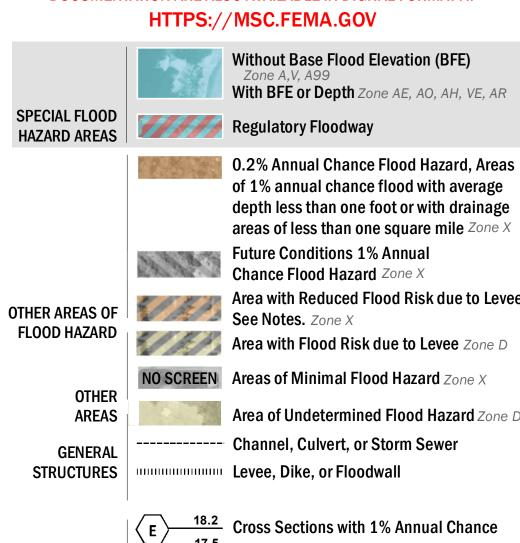


SEE FIS REPORT FOR DETAILED LEGEND AND INDEX MAP FOR FIRM PANEL LAYOUT THE INFORMATION DEPICTED ON THIS MAP AND SUPPORTING DOCUMENTATION ARE ALSO AVAILABLE IN DIGITAL FORMAT AT



Area with Reduced Flood Risk due to Levee Area of Undetermined Flood Hazard Zone D

17.5 Water Surface Elevation **Coastal Transect Coastal Transect Baseline** ------- Profile Baseline - Hydrographic Feature ----- 513 ---- Base Flood Elevation Line (BFE) Limit of Study

Jurisdiction Boundary

OTHER


FEATURES

For information and questions about this Flood Insurance Rate Map (FIRM), available products associated with this FIRM, including historic versions, the current map date for each FIRM panel, how to order products, or the National Flood Insurance Program (NFIP) in general, please call the FEMA Map Information eXchange at 1-877-FEMA-MAP (1-877-336-2627) or visit the FEMA Flood Map Service Center website at https://msc.fema.gov. Available products may include previously issued Letters of Map Change, a Flood Insurance Study Report, and/or digital versions of this map. Many of these products can be ordered or obtained directly from the website.

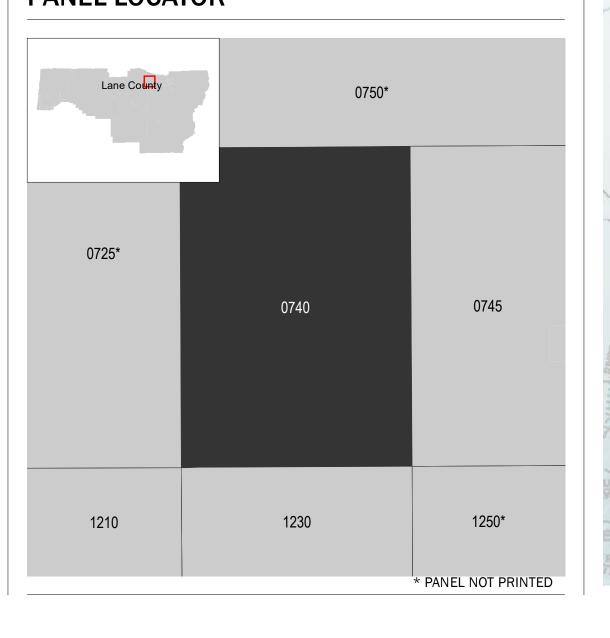
Communities annexing land on adjacent FIRM panels must obtain a current copy of the adjacent panel as well as the current FIRM Index. These may be ordered directly from the Flood Map Service Center at the number listed

For community and countywide map dates refer to the Flood Insurance Study Report for this jurisdiction. To determine if flood insurance is available in this community, contact your Insurance agent or call the National Flood Insurance Program at 1-800-638-6620.

Base map information shown on this FIRM was derived from multiple sources, including digital imagery provided by the National Agriculture Imagery Program, dated 2016.



PANEL LOCATOR



NATIONAL FLOOD INSURANCE PROGRAM FLOOD INSURANCE RATE MAP

LANE COUNTY, OREGON



Panel Contains:

PANEL 740 OF 2481

National Flood Insurance Program

FEMA

SZONEX

COMMUNITY LANE COUNTY NUMBER PANEL SUFFIX 415591 0740

PRELIMINARY 2/28/2020

> **VERSION NUMBER** 2.5.3.0 **MAP NUMBER** 41039C0740G **MAP REVISED**