

45° 41'15.02" N, 121° 35'37.55" W

## FLOOD HAZARD INFORMATION

## **NOTES TO USERS**

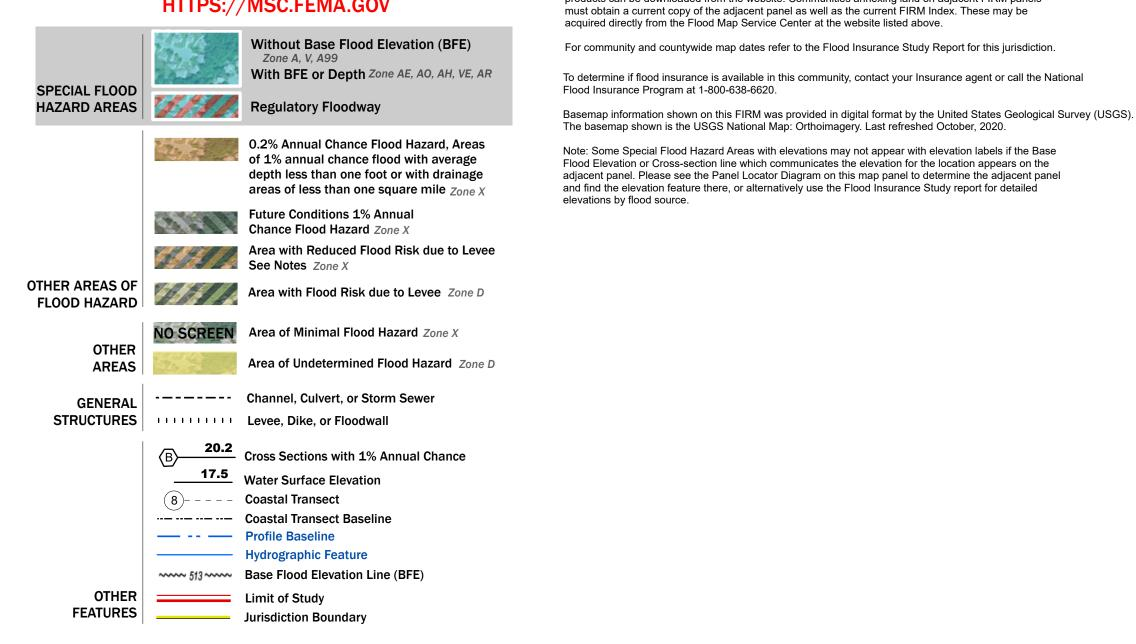
For information and questions about this Flood Insurance Rate Map (FIRM), available effective flood hazard

Service Center website at https://msc.fema.gov. Available products may include previously issued Letters of Map Change, a Flood Insurance Study Report, and/or digital versions of this map. Many of these products can be downloaded from the website. Communities annexing land on adjacent FIRM panels

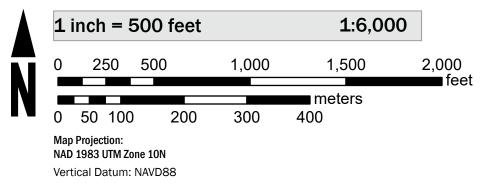
information for your community, or the National Flood Insurance Program (NFIP) in general, please call the FEMA

Mapping and Insurance Information eXchange at 1-877-FEMA-MAP (1-877-336-2627) or visit the FEMA Flood Map

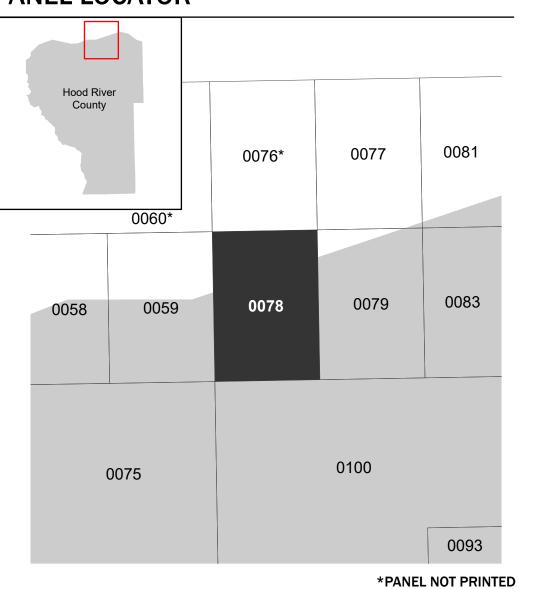
SEE FIS REPORT FOR DETAILED LEGEND AND INDEX MAP FOR FIRM PANEL LAYOUT THE INFORMATION DEPICTED ON THIS MAP AND SUPPORTING DOCUMENTATION ARE ALSO AVAILABLE IN DIGITAL FORMAT AT HTTPS://MSC.FEMA.GOV



## SCALE



## PANEL LOCATOR



HOOD RIVER COUNTY OREGON AND INCORPORATED AREAS **Panel Contains:** 

NATIONAL FLOOD INSURANCE PROGRAM

FLOOD INSURANCE RATE MAP



COMMUNITY HOOD RIVER COUNTY UNINCORPORATED AREAS

National Flood Insurance Program

**FEMA** 

NUMBER PANEL SUFFIX 410086 0078 C

MAP NUMBER 41027C0078C EFFECTIVE DATE Prelim Issue Date: 08/30/2024

121°36'0"W