

119°4'0"W

FEMA

119°4'0"W

FLOOD HAZARD INFORMATION

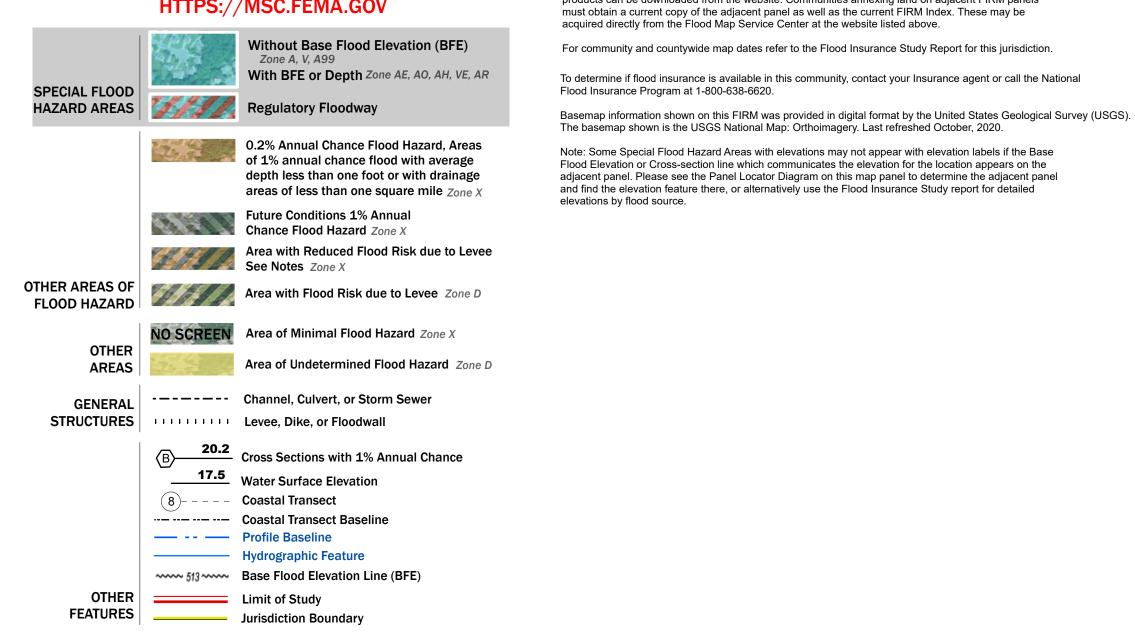
NOTES TO USERS

For information and questions about this Flood Insurance Rate Map (FIRM), available effective flood hazard


Service Center website at https://msc.fema.gov. Available products may include previously issued Letters of Map Change, a Flood Insurance Study Report, and/or digital versions of this map. Many of these products can be downloaded from the website. Communities annexing land on adjacent FIRM panels

information for your community, or the National Flood Insurance Program (NFIP) in general, please call the FEMA Mapping and Insurance Information eXchange at 1-877-FEMA-MAP (1-877-336-2627) or visit the FEMA Flood Map

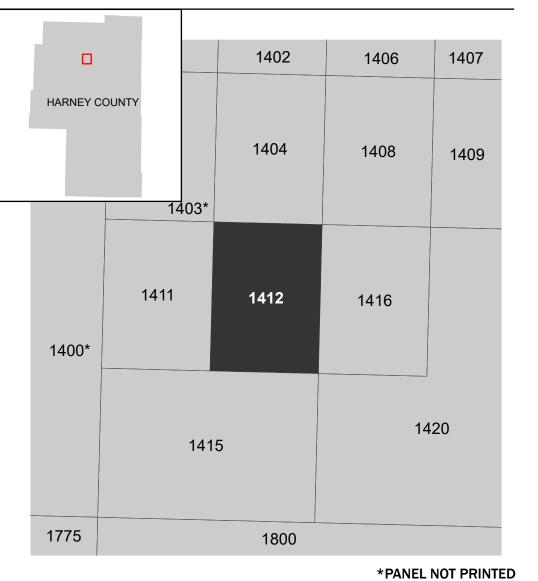
SEE FIS REPORT FOR DETAILED LEGEND AND INDEX MAP FOR FIRM PANEL LAYOUT THE INFORMATION DEPICTED ON THIS MAP AND SUPPORTING DOCUMENTATION ARE ALSO AVAILABLE IN DIGITAL FORMAT AT HTTPS://MSC.FEMA.GOV



SCALE



PANEL LOCATOR



NATIONAL FLOOD INSURANCE PROGRAM National Flood Insurance Program FLOOD INSURANCE RATE MAP HARNEY COUNTY OREGON AND INCORPORATED AREAS **Panel Contains:** COMMUNITY NUMBER PANEL SUFFIX CITY OF HINES BURNS PAIUTE 410085 1412 410281 1412 RESERVATION CITY OF HINES HARNEY COUNTY 410083 1412 F UNINCORPORATED AREAS

> MAP NUMBER 41025C1412F EFFECTIVE DATE Prelim Issue Date: 05/27/2022