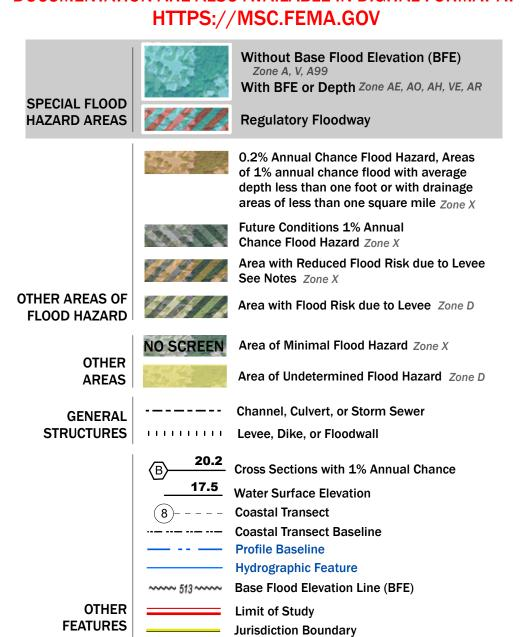


DOCUMENTATION ARE ALSO AVAILABLE IN DIGITAL FORMAT AT



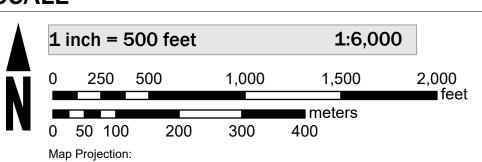
Service Center website at https://msc.fema.gov. Available products may include previously issued Letters of Map Change, a Flood Insurance Study Report, and/or digital versions of this map. Many of these products can be downloaded from the website. Communities annexing land on adjacent FIRM panels must obtain a current copy of the adjacent panel as well as the current FIRM Index. These may be acquired directly from the Flood Map Service Center at the website listed above.

For community and countywide map dates refer to the Flood Insurance Study Report for this jurisdiction.

To determine if flood insurance is available in this community, contact your Insurance agent or call the National Flood Insurance Program at 1-800-638-6620.

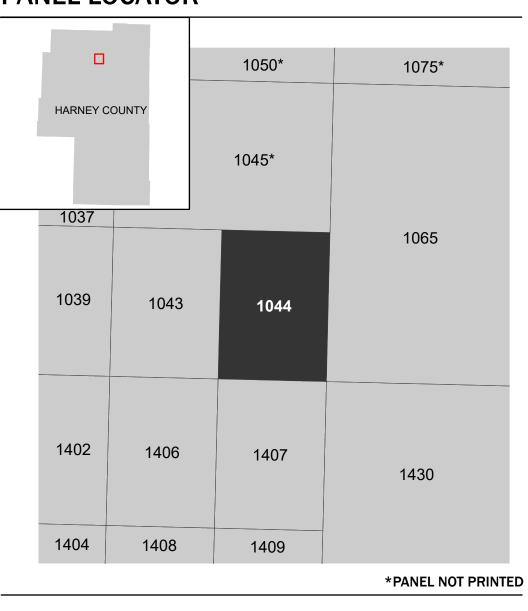
Basemap information shown on this FIRM was provided in digital format by the United States Geological Survey (USGS). The basemap shown is the USGS National Map: Orthoimagery. Last refreshed October, 2020.

Note: Some Special Flood Hazard Areas with elevations may not appear with elevation labels if the Base Flood Elevation or Cross-section line which communicates the elevation for the location appears on the adjacent panel. Please see the Panel Locator Diagram on this map panel to determine the adjacent panel and find the elevation feature there, or alternatively use the Flood Insurance Study report for detailed elevations by flood source.



NAD 1983 UTM Zone 11N Vertical Datum: NAVD88

PANEL LOCATOR



HARNEY COUNTY **OREGON**

AND INCORPORATED




Panel Contains:

AREAS

COMMUNITY HARNEY COUNTY UNINCORPORATED

NUMBER PANEL SUFFIX 410083 1044 F



MAP NUMBER 41025C1044F EFFECTIVE DATE

Prelim Issue Date: 05/27/2022