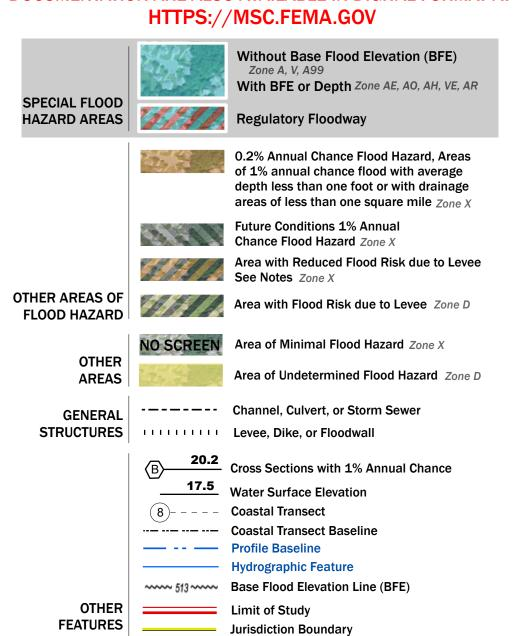


DOCUMENTATION ARE ALSO AVAILABLE IN DIGITAL FORMAT AT




information and questions about this Flood Insurance Rate Map (FIRM), available effective flood nazard information for your community, or the National Flood Insurance Program (NFIP) in general, please call the FEMA Mapping and Insurance Information exchange at 1-877-FEMA-MAP (1-877-336-2627) or visit the FEMA Flood Map Service Center website at <a href="https://msc.fema.gov">https://msc.fema.gov</a>. Available products may include previously issued Letters of Map Change, a Flood Insurance Study Report, and/or digital versions of this map. Many of these products can be downloaded from the website. Communities annexing land on adjacent FIRM panels must obtain a current copy of the adjacent panel as well as the current FIRM Index. These may be acquired directly from the Flood Map Service Center at the website listed above.

For community and countywide map dates refer to the Flood Insurance Study Report for this jurisdiction.

Flood Insurance Program at 1-800-638-6620. Basemap information shown on this FIRM was provided in digital format by the United States Geological Survey (USGS). The basemap shown is the USGS National Map: Orthoimagery. Last refreshed October, 2020.

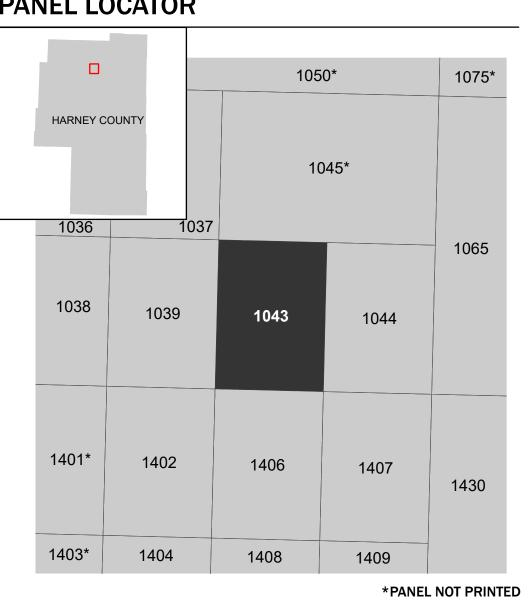
To determine if flood insurance is available in this community, contact your Insurance agent or call the National

Note: Some Special Flood Hazard Areas with elevations may not appear with elevation labels if the Base Flood Elevation or Cross-section line which communicates the elevation for the location appears on the adjacent panel. Please see the Panel Locator Diagram on this map panel to determine the adjacent panel and find the elevation feature there, or alternatively use the Flood Insurance Study report for detailed elevations by flood source.



NAD 1983 UTM Zone 11N Vertical Datum: NAVD88

## PANEL LOCATOR




HARNEY COUNTY **OREGON** AND INCORPORATED **AREAS** 



**Panel Contains:** 

COMMUNITY HARNEY COUNTY UNINCORPORATED

NUMBER PANEL SUFFIX



410083 1043 F

MAP NUMBER 41025C1043F EFFECTIVE DATE **Prelim Issue Date: 05/27/2022**