


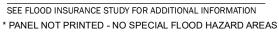
ATTENTION: The corporate limits shown on this FIRM Index are based on the best information available at the time of publication. As such, they may be more current than those shown on FIRM panels issued before TBD

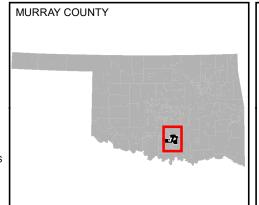


Map Projection: NAD 1983 State Plane Oklahoma FIPS 3502 Feet; Western Hemisphere: Vertical Datum: NAVD88

THE INFORMATION DEPICTED ON THIS MAP AND SUPPORTING DOCUMENTATION ARE ALSO AVAILABLE IN DIGITAL FORMAT AT

## HTTPS://MSC.FEMA.GOV





## NATIONAL FLOOD INSURANCE PROGRAM

FLOOD INSURANCE RATE MAP INDEX

MURRAY COUNTY, OKLAHOMA and Incorporated Areas

PANELS PRINTED:

0025, 0050, 0075, 0100, 0125, 0138, 0140, 0150, 0163, 0164, 0165, 0175, 0200, 0225, 0250, 0255, 0260, 0275, 0280, 0300,0325, 0350

> **PRELIMINARY** 8/27/2021



40099CIND1A **EFFECTIVE DATE**