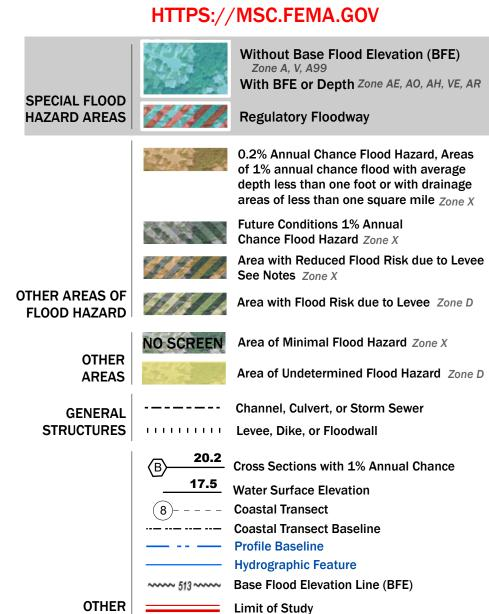
34° 26'15.02" N, Zone A Zone A 96° 18'45.03" W 34° 26'15.02" N, 96° 22'30.03" W Coal County Unincorporated Areas 400510 34° 22'30.02" N, 96° 22'30.03" W 96° 18'45.03" W 96°22'0"W **SCALE** FLOOD HAZARD INFORMATION **NOTES TO USERS** NATIONAL FLOOD INSURANCE PROGRAM National Flood Insurance Program FEMA

SEE FIS REPORT FOR DETAILED LEGEND AND INDEX MAP FOR FIRM PANEL LAYOUT THE INFORMATION DEPICTED ON THIS MAP AND SUPPORTING DOCUMENTATION ARE ALSO AVAILABLE IN DIGITAL FORMAT AT



Jurisdiction Boundary

FEATURES

For information and questions about this Flood Insurance Rate Map (FIRM), available effective flood hazard information for your community, or the National Flood Insurance Program (NFIP) in general, please call the FEMA Mapping and Insurance Information eXchange at 1-877-FEMA-MAP (1-877-336-2627) or visit the FEMA Flood Map Service Center website at https://msc.fema.gov. Available products may include previously issued Letters of Map Change, a Flood Insurance Study Report, and/or digital versions of this map. Many of these products can be downloaded from the website. Communities annexing land on adjacent FIRM panels must obtain a current copy of the adjacent panel as well as the current FIRM Index. These may be acquired directly from the Flood Map Service Center at the website listed above.

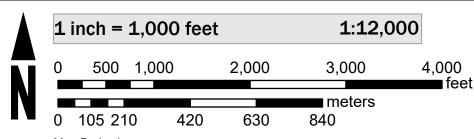
For community and countywide map dates refer to the Flood Insurance Study Report for this jurisdiction. To determine if flood insurance is available in this community, contact your Insurance agent or call the National Flood Insurance Program at 1-800-638-6620.

Basemap information shown on this FIRM was provided in digital format by the United States Geological Survey (USGS). The basemap shown is the USGS National Map: Orthoimagery. Last refreshed October, 2020.

This map complies with FEMA's standards for the use of digital flood maps if it is not void as described below. The basemap shown complies with FEMA's basemap accuracy standards. This map image is void if one or more of the following map elements do not appear: basemap imagery, flood zone labels, legend, scale bar,

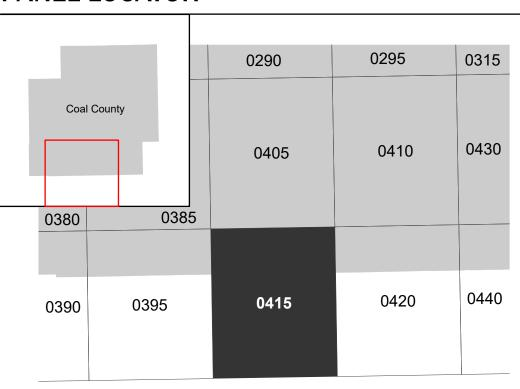
map creation date, community identifiers, FIRM panel number, and FIRM Issue Date or Effective Date. Note: Some Special Flood Hazard Areas with elevations may not appear with elevation labels if the Base Flood Elevation or Cross-section line which communicates the elevation for the location appears on the adjacent panel. Please see the Panel Locator Diagram on this map panel to determine the adjacent panel and find the elevation feature there, or alternatively use the Flood Insurance Study report for detailed

elevations by flood source.



Map Projection: NAD 1983 StatePlane Oklahoma South FIPS 3502 Feet Vertical Datum: NAVD88

PANEL LOCATOR



FLOOD INSURANCE RATE MAP

COAL COUNTY OKLAHOMA AND INCORPORATED



Panel Contains:

AREAS

COMMUNITY COAL COUNTY UNINCORPORATED AREAS

NUMBER PANEL SUFFIX 400510 0415 C

MAP NUMBER 40029C0415C EFFECTIVE DATE **Prelim Issue Date: 10/15/2021**