

Limit of Study

Jurisdiction Boundary

FEATURES

For community and countywide map dates refer to the Flood Insurance Study Report for this jurisdiction. To determine if flood insurance is available in this community, contact your Insurance agent or call the National Flood Insurance Program at 1-800-638-6620.


The basemap shown is the USGS National Map: Orthoimagery. Last refreshed October, 2020.

This map complies with FEMA's standards for the use of digital flood maps if it is not void as described below.

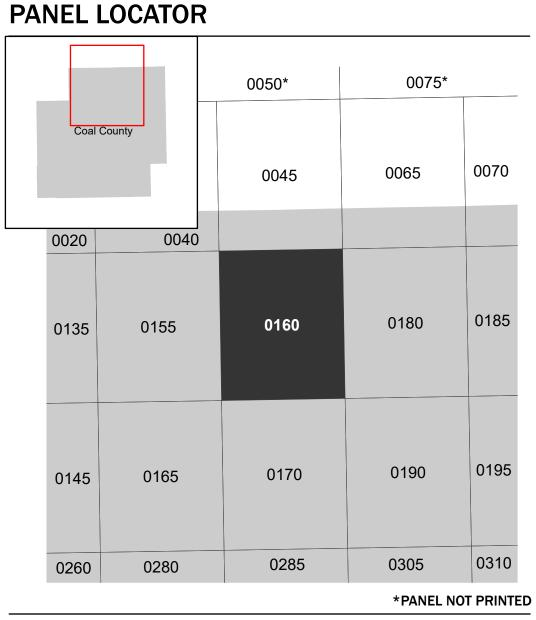
Basemap information shown on this FIRM was provided in digital format by the United States Geological Survey (USGS).

The basemap shown complies with FEMA's basemap accuracy standards. This map image is void if one or more of the following map elements do not appear: basemap imagery, flood zone labels, legend, scale bar, map creation date, community identifiers, FIRM panel number, and FIRM Issue Date or Effective Date.

Note: Some Special Flood Hazard Areas with elevations may not appear with elevation labels if the Base Flood Elevation or Cross-section line which communicates the elevation for the location appears on the adjacent panel. Please see the Panel Locator Diagram on this map panel to determine the adjacent panel and find the elevation feature there, or alternatively use the Flood Insurance Study report for detailed elevations by flood source.



NAD 1983 StatePlane Oklahoma South FIPS 3502 Feet Vertical Datum: NAVD88




AND INCORPORATED



Panel Contains:

AREAS

COMMUNITY COAL COUNTY UNINCORPORATED NUMBER PANEL SUFFIX 400510 0160 C



MAP NUMBER 40029C0160C **EFFECTIVE DATE Prelim Issue Date: 10/15/2021**