

84°20'0"W

39° 30'0.09" N, 84° 20'37.52" W

39° 30'0.09" N, 84° 18'45.02" W

FLOOD HAZARD INFORMATION

NOTES TO USERS

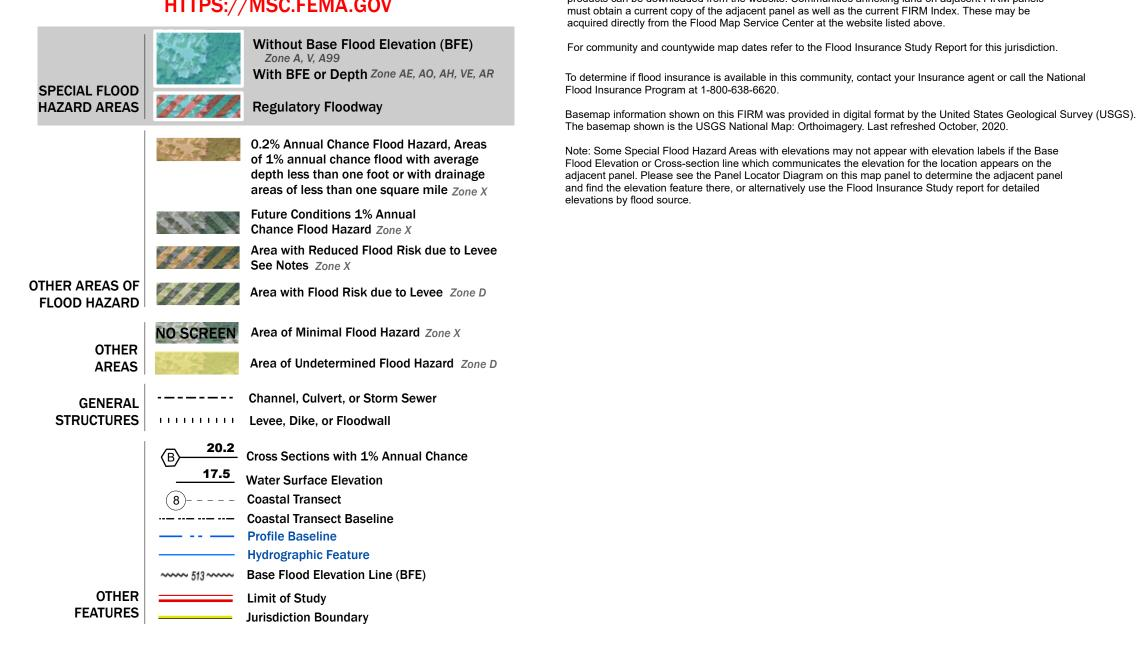
84°20'0"W

For information and questions about this Flood Insurance Rate Map (FIRM), available effective flood hazard

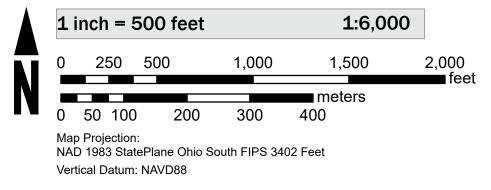
Service Center website at https://msc.fema.gov. Available products may include previously issued Letters of Map Change, a Flood Insurance Study Report, and/or digital versions of this map. Many of these products can be downloaded from the website. Communities annexing land on adjacent FIRM panels

information for your community, or the National Flood Insurance Program (NFIP) in general, please call the FEMA Mapping and Insurance Information eXchange at 1-877-FEMA-MAP (1-877-336-2627) or visit the FEMA Flood Map

SEE FIS REPORT FOR DETAILED LEGEND AND INDEX MAP FOR FIRM PANEL LAYOUT THE INFORMATION DEPICTED ON THIS MAP AND SUPPORTING DOCUMENTATION ARE ALSO AVAILABLE IN DIGITAL FORMAT AT HTTPS://MSC.FEMA.GOV



SCALE



PANEL LOCATOR



NATIONAL FLOOD INSURANCE PROGRAM FLOOD INSURANCE RATE MAP

WARREN COUNTY, OHIO AND INCORPORATED AREAS




Panel Contains:

FEMA

COMMUNITY WARREN COUNTY UNINCORPORATED AREAS

NUMBER PANEL SUFFIX 390757 0102 F



MAP NUMBER 39165C0102F EFFECTIVE DATE Prelim Issue Date: 03/31/2023