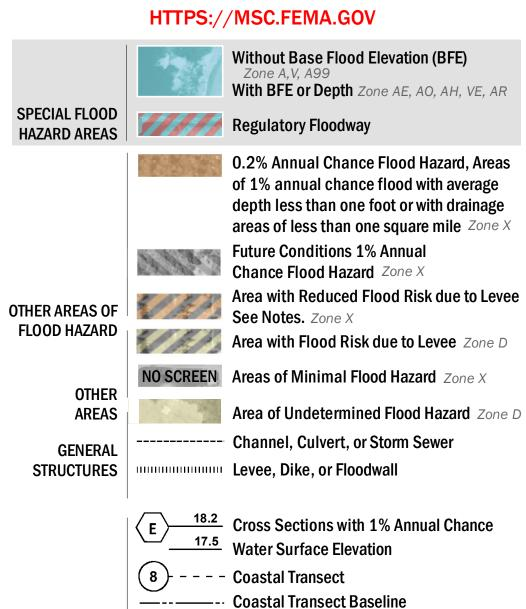


SEE FIS REPORT FOR DETAILED LEGEND AND INDEX MAP FOR FIRM PANEL LAYOUT THE INFORMATION DEPICTED ON THIS MAP AND SUPPORTING DOCUMENTATION ARE ALSO AVAILABLE IN DIGITAL FORMAT AT



-------- Profile Baseline

OTHER

FEATURES

- Hydrographic Feature

Jurisdiction Boundary

---- 513 ---- Base Flood Elevation Line (BFE)

Limit of Study

For information and questions about this Flood Insurance Rate Map (FIRM), available products associated with this FIRM, including historic versions, the current map date for each FIRM panel, how to order products, or the National Flood Insurance Program (NFIP) in general, please call the FEMA Map Information eXchange at 1-877-FEMA-MAP (1-877-336-2627) or visit the FEMA Flood Map Service Center website at https://msc.fema.gov. Available products may include previously issued Letters of Map Change, a Flood Insurance Study Report, and/or digital versions of this map.

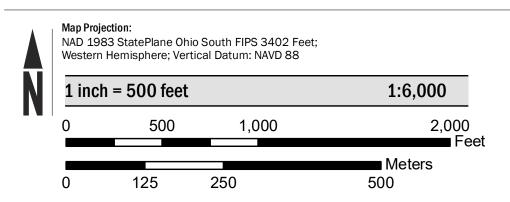
Many of these products can be ordered or obtained directly from the website.

Communities annexing land on adjacent FIRM panels must obtain a current copy of the adjacent panel as well as the current FIRM Index. These may be ordered directly from the Flood Map Service Center at the number listed

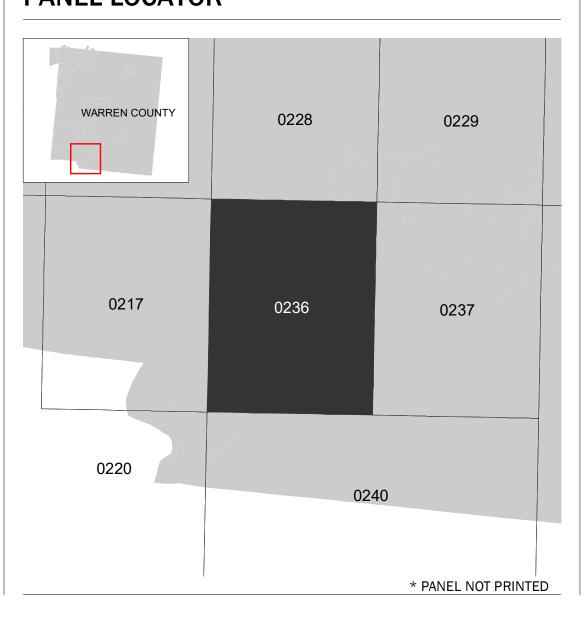
For community and countywide map dates refer to the Flood Insurance Study Report for this jurisdiction.

To determine if flood insurance is available in this community, contact your Insurance agent or call the National Flood Insurance Program at 1-800-638-6620.

Base map information shown on this FIRM was provided in digital format by the United States Geological Survey (USGS), US Census Bureau, FEMA, the State of Ohio, and Warren County, Ohio. Orthophotography was obtained from the Ohio Statewide Imagery Program (OSIP III), dated 2018.



PANEL LOCATOR



NATIONAL FLOOD INSURANCE PROGRAM

WARREN COUNTY, OHIO and Incorporated Areas



Panel Contains:

PANEL 236 OF 280

National Flood Insurance Program

S ZONE X

Panel Contains:

COMMUNITY

NUMBER

PANEL

SUFFIX

MAINEVILLE, VILLAGE

OF

WARREN COUNTY

390757

0236

F

PRELIMINARY 02/03/2021

VERSION NUMBER
2.5.3.5

MAP NUMBER
39165C0236F

MAP REVISED