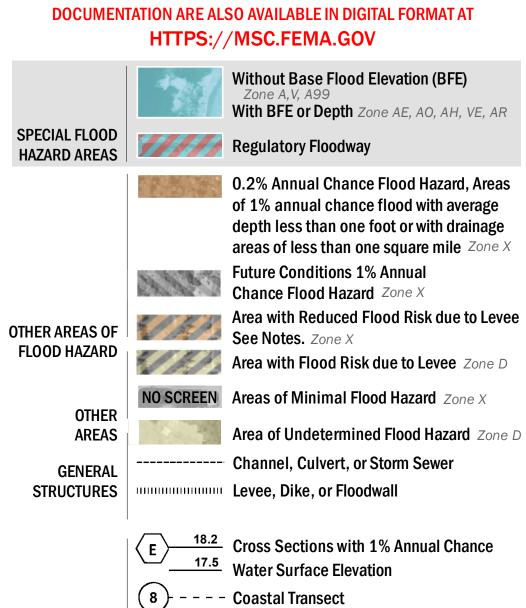


SEE FIS REPORT FOR DETAILED LEGEND AND INDEX MAP FOR FIRM PANEL LAYOUT THE INFORMATION DEPICTED ON THIS MAP AND SUPPORTING



**Coastal Transect Baseline** 

- Hydrographic Feature

**Jurisdiction Boundary** 

---- 513 ---- Base Flood Elevation Line (BFE)

Limit of Study

-------- Profile Baseline

OTHER

**FEATURES** 

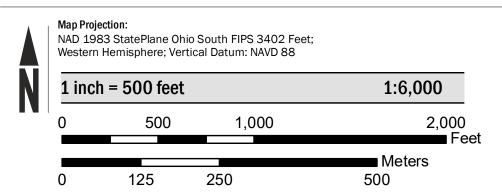
For information and questions about this Flood Insurance Rate Map (FIRM), available products associated with this FIRM, including historic versions, the current map date for each FIRM panel, how to order products, or the National Flood Insurance Program (NFIP) in general, please call the FEMA Map Information eXchange at 1-877-FEMA-MAP (1-877-336-2627) or visit the FEMA Flood Map Service Center website at https://msc.fema.gov. Available products may include previously issued Letters of Map Change, a Flood Insurance Study Report, and/or digital versions of this map. Many of these products can be ordered or obtained directly from the website.

Communities annexing land on adjacent FIRM panels must obtain a current copy of the adjacent panel as well as the current FIRM Index. These may be ordered directly from the Flood Map Service Center at the number listed

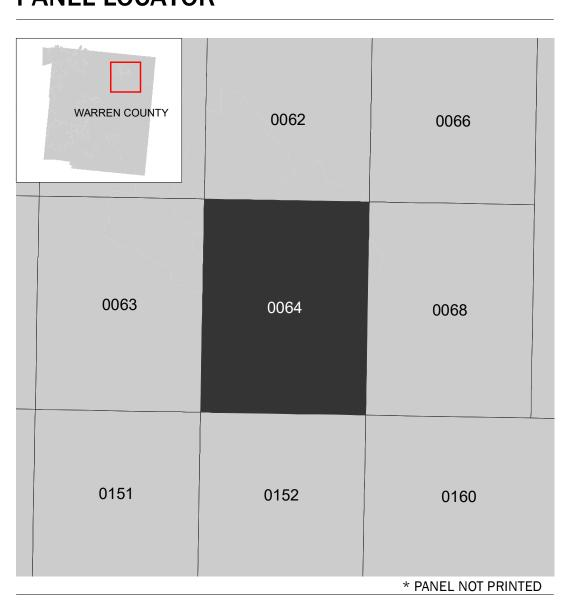
For community and countywide map dates refer to the Flood Insurance Study Report for this jurisdiction.

To determine if flood insurance is available in this community, contact your Insurance agent or call the National Flood Insurance Program at 1-800-638-6620.

Base map information shown on this FIRM was provided in digital format by the United States Geological Survey (USGS), US Census Bureau, FEMA, the State of Ohio, and Warren County, Ohio. Orthophotography was obtained from the Ohio Statewide Imagery Program (OSIP III), dated 2018.



## **PANEL LOCATOR**



NATIONAL FLOOD INSURANCE PROGRAM FLOOD INSURANCE RATE MAP

WARREN COUNTY, OHIO PANEL 64 OF 280

National

S ZONE X



Panel Contains: PANEL SUFFIX COMMUNITY NUMBER CORWIN, VILLAGE OF 0064 390555 WARREN COUNTY 390757 0064 WAYNESVILLE, 390565 0064 VILLAGE OF

> **PRELIMINARY** 02/03/2021

> > **VERSION NUMBER** 2.5.3.5 **MAP NUMBER** 39165C0064F

> > > MAP REVISED