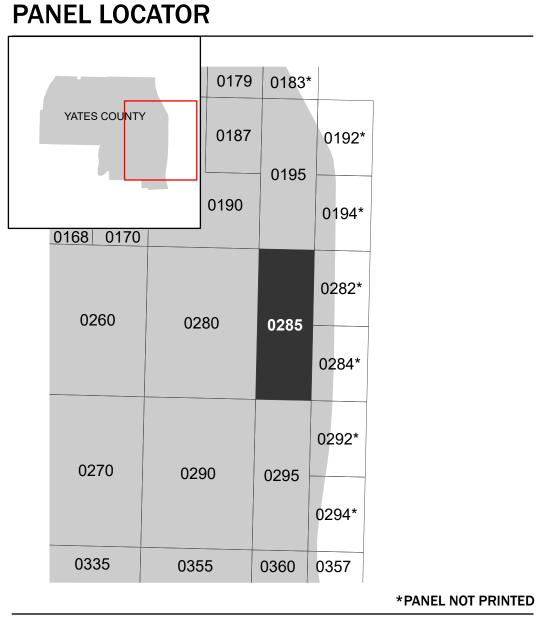
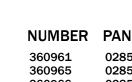
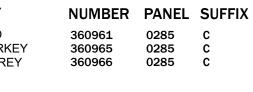


Note: Some Special Flood Hazard Areas with elevations may not appear with elevation labels if the Base Flood Elevation or Cross-section line which communicates the elevation for the location appears on the adjacent panel. Please see the Panel Locator Diagram on this map panel to determine the adjacent panel and find the elevation feature there, or alternatively use the Flood Insurance Study report for detailed elevations by flood source.



COMMUNITY TOWN OF MILO TOWN OF STARKEY TOWN OF TORREY





MAP NUMBER 36123C0285C EFFECTIVE DATE **Prelim Issue Date: 05/01/2023**