

42° 33'45.03" N, 77° 22'30.01" W

## **FLOOD HAZARD INFORMATION**

## **NOTES TO USERS**

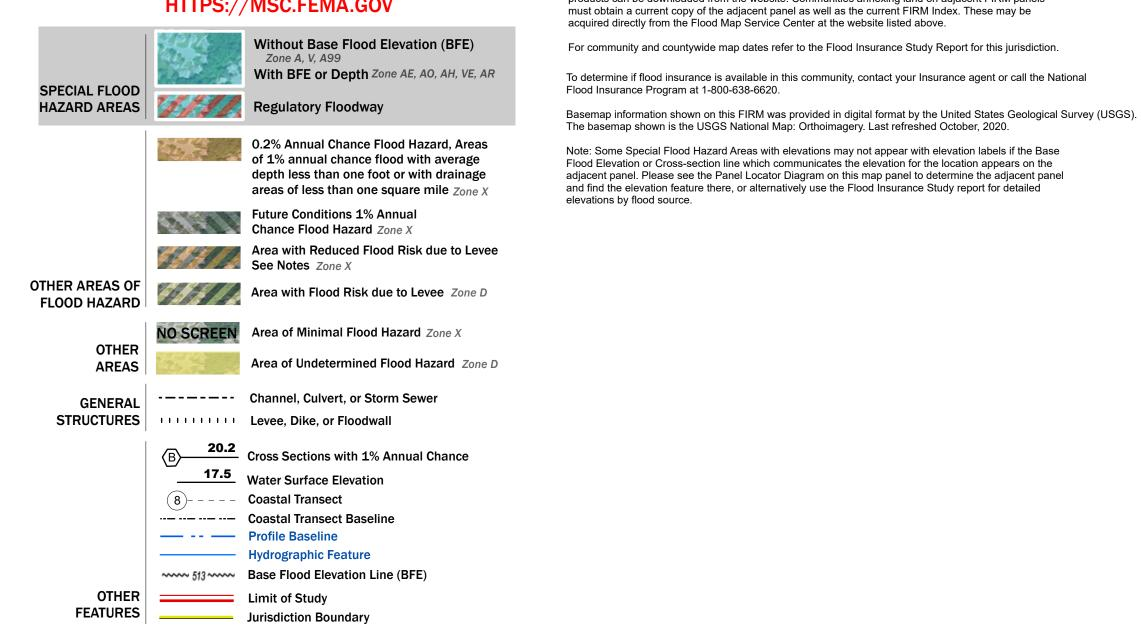
For information and questions about this Flood Insurance Rate Map (FIRM), available effective flood hazard

information for your community, or the National Flood Insurance Program (NFIP) in general, please call the FEMA Mapping and Insurance Information eXchange at 1-877-FEMA-MAP (1-877-336-2627) or visit the FEMA Flood Map Service Center website at https://msc.fema.gov. Available products may include previously issued Letters of Map Change, a Flood Insurance Study Report, and/or digital versions of this map. Many of these products can be downloaded from the website. Communities annexing land on adjacent FIRM panels

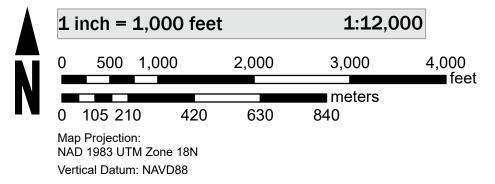
77°22'0"W

77°22'0"W

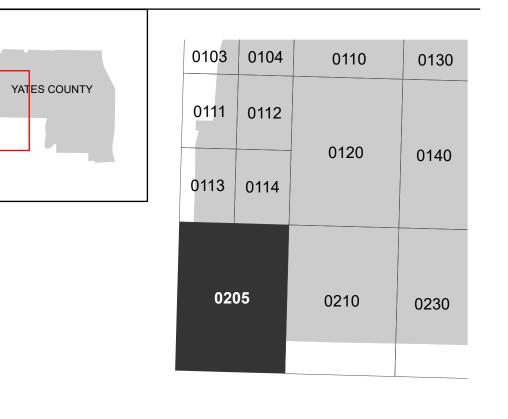
SEE FIS REPORT FOR DETAILED LEGEND AND INDEX MAP FOR FIRM PANEL LAYOUT THE INFORMATION DEPICTED ON THIS MAP AND SUPPORTING DOCUMENTATION ARE ALSO AVAILABLE IN DIGITAL FORMAT AT HTTPS://MSC.FEMA.GOV



## SCALE



## PANEL LOCATOR



NATIONAL FLOOD INSURANCE PROGRAM National Flood Insurance Program S FEMA FLOOD INSURANCE RATE MAP YATES COUNTY **NEW YORK** ALL JURISDICTIONS **Panel Contains:** COMMUNITY TOWN OF ITALY BIZONE X ---



77°18'0"W

NUMBER PANEL SUFFIX

360958 0205 C

MAP NUMBER 36123C0205C EFFECTIVE DATE Prelim Issue Date: 05/01/2023

77°20'0"W